Attachment L

Prince Alfred Park Plan of Management





Contents

Rec	onciliation Statement	4
Part	A Management Framework	5
1.	Introduction	6
2.	Land description	16
3.	Legislative context	27
4.	Strategic context	30
5.	Community guiding principles	34
6.	Basis for management	36
7.	Review of the plan	42
Part	B Management of community land categories	43
8.	General requirements	44
9.	Management targets and strategies	52
10.	Park category - authorisations	58
11.	Sportsground category - authorisations	62
12.	General Community Use category - authorisations	65
13.	Appendices	70

List of tables and figures

Figure 1. PoM process	7
Table 1. Summary land information	16
Figure 2. Site Plan	18
Table 2. Usage and condition of facilities and improvements	25
Table 3. Existing leases and licences	26
Table 4. Community land categorisation	39
Figure 3. Community land categorisation map	41
Table 5. Permissible uses and development activities – Park Category	58
Table 6. Express authorisation of leases, licences, short-term uses and other estates – Park Category	59
Table 7. Permissible uses and development activities – Sportsground Category	62
Table 8. Express authorisation of leases, licences, short- term uses and other estates – Sportsground Category	63
Table 9. Permissible uses and development activities – General Community Use Category	65
Table 10. Express authorisation of leases, licences, short- term uses and other estates – General Community Use Category	67
Category	O1

Reconciliation Statement

Our vision for reconciliation is a Sydney that values the living cultures of Aboriginal and Torres Strait Islander people, embraces the truthful reflection of the history and experiences of First Nations peoples, and is dedicated to equity, opportunity and respect for Aboriginal and Torres Strait Islander communities.

In taking action, the City strives to reflect the needs and aspirations of Sydney's First Nations communities and recognise their impact and contribution. The City will listen to and elevate the voices of Aboriginal and Torres Strait Islander peoples.

Source:

City of Sydney Stretch Reconciliation Plan November 2020 – November 2023

Part A Management Framework

1. Introduction

What is a PoM

A Plan of Management ("PoM") is a document which provides a clear set of guidelines for the short and long-term management of a parcel of community land owned by Council or Crown land under Council's care, control and management.

A PoM outlines how a park, facility or civic space will be used, improved and managed in the future. It identifies Council's goals and objectives for the land, and establishes the overall direction for its planning, resource management and maintenance.

Under section 37 of the Local Government Act 1993, the PoM must also:

- Describe the condition of the land, any buildings or other improvements on the land as at the adoption of the plan
- Describe the use of the land
- State the purposes for which the land will be used.

This PoM has been prepared in accordance with and seeks adoption under the LG Act and CLM Act.

Need for the PoM

The Crown Land Management Act 2016 ("CLM Act") commenced on 1 July 2018, introducing a consolidated, modern piece of legislation to govern the management of Crown land in New South Wales.

The CLM Act introduces significant changes to the management of Crown land by councils. Specifically, councils are now required to manage dedicated or reserved Crown land as if it were public land under the Local Government Act 1993 ("LG Act").

Prince Alfred Park (Crown Reserve D.500038) is now treated as "community land" under the LG Act requiring a PoM.

Process for preparing the PoM

Figure 1 on the following page illustrates the process for preparing the PoM that has been undertaken by the City of Sydney.

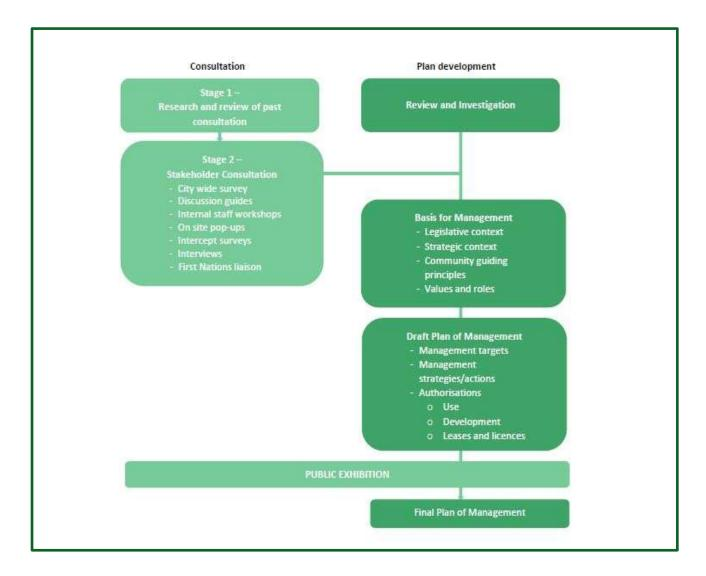
The process has integrated extensive consultation with the broader community, First Nations stakeholders and other authority stakeholders.

Purpose of the PoM

Under section 36 of the Local Government Act 1993, a PoM must:

- Categorise the land in accordance with the legislation
- Contain objectives and performance targets for the management of the land
- Specify the means by which Council proposes to achieve the objectives and performance targets
- Specify how achievement of the objectives and performance targets are to be assessed.

Figure 1. PoM process



Consultation

Purpose of the consultation program

The purpose of the community engagement was to understand the community's vision for Crown land spaces, how the community use the land now and how they would like to use the land in the future.

An important aspect of the engagement program was to recognise the important relationship that Aboriginal and Torres Strait Islander peoples have to these spaces, strengthen the relationship with the Aboriginal and Torres Strait Islander communities and use the PoMs as an opportunity to further recognise and foster Aboriginal peoples custodianship, living culture and connection to these places.

The opportunity to participate in the engagement program was communicated to the community via:

- A letter to local residents from the City of Sydney
- Sydney Your Say web page
- Notification signs in parks
- Decals with QR code on footpaths in parks, reserves and civic spaces
- E-newsletter sent to a targeted stakeholder list.

The Engagement program

The engagement program consisted of an online survey, intercept surveys and pop-ups at some of the Crown land spaces, a conversation guide and community and staff workshops.

The surveys and pop-up boards sought to gather statistical data around community values and uses of Crown land, and the workshops provided an opportunity for more in depth discussions around Crown land within different locations across the city and specifically with the First Nations community.

Children's activity kits were also sent to schools in the area and provided an opportunity for children in years 3-6 to participate.

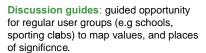
Detailed findings of the engagement program are outlined in the separate Crown Reserves Plan of Management Engagement Report February 2021.

What we heard - community engagement

The community engagement report noted the following highlights:

- Strong support for the recognition and practice of First Nations peoples continuous connection to Country and important role as caretakers and knowledge holders of these spaces
- Public open spaces are important for mental health, wellbeing and provide a place of refuge and sanctuary for all
- Open, green and natural public spaces in the city are highly valued and should accommodate the needs of the growing population
- Accessible, safe and inclusive open spaces are important for everyone to enjoy
- Diverse and unique open spaces that manage our shared spaces fairly
- Open spaces that support wildlife and biodiversity
- Preserving our open spaces and safeguarding their history for the future
- Improving amenities in our open spaces to increase accessibility and support community use

City-wide survey: seek to understand community values and visions for their open spaces (informs both generic and specific and specific and an angement)



Internal staff workshop: internal City of Sydney staff workshop



Engagement tools to inform general plans of management

or cyclicy stair workshop

City-wide survey: opportunity to comment

on general issues in addition to specific parks according to preference.

of significance.



Discussion guides: guided opportunity for regular user groups (e.g schools, sporting clabs) to map values, and places



On-site pop-ups/intercept surveys: popups/intercept surveys in the specificpar ks at specifictimes to capture a wide variety of feedback.



tools to inform specific plans of management

Engagement

Interviews with key stakeholders: We will conduct interviews with key external stakeholders.



Work in partnership with local First Nations leaders and groups: liaison with Aboriginal and Torres Strait Islander stakeholders.



Children told us they value parks because...

"It has at least one thing everybody likes"

"Its just beautiful"

"There is space"

"They make me happy"

"When going outdoors it's nice to be in a place that is well maintained and easy to access"

"I like having time with nature"

"Everyone's welcome there"

What we heard - First Nations engagement

A series of **general principles** for the integration of First Nations input into the management of Crown land in the City of Sydney were identified during the conversations. These included:

- Access to land as a human right of Indigenous peoples (UN Convention on the Rights of Indigenous Peoples)
- Recognition and respect for sacred sites and places
- Truth telling
- Talking about Country helps bring the community together
- The environment as living culture
- Importance of waterways and wetlandsrivers tell stories
- Creating opportunities for Aboriginal economic benefit
- First Nations design principles that recognise:
 - local cultural knowledge
 - sustainability and resilience

Putting the principles into action – potential ways that these principles can be followed through by Council and others were also discussed:

The environment as living culture

Imagine having a space like this in Sydney that is real and permanent, not just digital (in response to Brett Leavy's animation – Warrane)

- Respecting ancestral sites
- Connecting places by Songlines (these include many main roads in Sydney)
- Returning Country to how it was (preinvasion)
- A holistic approach: not just land but also water, sky, seasons, cultural calendar, plants and animals
- Implement 'Caring for Country' principles (including maintenance, planting, holistic understanding of Country, etc.)
- Important to return the knowledge of waterways and wetlands. Rivers tell stories and are an historical link that have been covered up over time

- Commitment to healing Country
- Designing with Country a number of participants referred to the work of the State Government Architect

Language and naming

The use of language needs to go beyond naming

- Dual naming in local language based on a geographical feature
- Incorporating Gadigal language into descriptions will help the community better understand the meaning of these places
- Recognising that the first language of this place is the authentic language
- Removal of colonial names of parks

Decolonising spaces and truth-telling

We need a different way of looking at 'monuments' – as significant, empowering, culturally correct markers of the truth

- Trees of significance as monuments
- Sites of significance as monuments
- Take leadership on dealing with colonial artefacts
- Gadigal artists creating new markers of truth

Visibility

We are here - this land was never ceded

- The need to make this more visible in Sydney
- Participants referenced how New Zealand is Indigenous culture, practices and perspectives visible to international visitors
- The potential to push digital notifications when walking on different bits of land (i.e. a notification to acknowledge/welcome to country, when you are close to a sacred site or a burial ground, etc.)
- Permanent acknowledgement in each space that enlivens and engages - not just commemorative

Significance of Sydney as the site of invasion and first contact

Make these important places recognisable to Aboriginal people

 Sydney as the first frontier means it is a critical place for truth-telling and healing trauma

- Recognise the cultural disruption and diaspora in Sydney
- Burial grounds and should be part of truthtelling
- Recognise places of protest

Practicing and sharing culture and supporting community

- Returning cultural fishing (e.g. Woolloomooloo and Pyrmont)
- Dedicated spaces to practice culture and interact with the community
- Dedicated ceremonial spaces practical for events
- Maker-spaces (places for creating) that are culturally correct
- Locations to busk, make things, be social and demonstrate culture
- Importance of community festivals Yabun at Victoria Park

Economic and cultural ownership and management

- Importance of cultural ownership and intellectual property rights
- Ongoing employment and business opportunities at all levels
- Making, markets, food, trading, learning etc should be able to be practiced somewhere permanently (not a one-off event).
- There are effective working examples of shared arrangements with State Government (DPIE) who work with Metropolitan Local Aboriginal Land Council on protecting and managing places
- The Metropolitan Local Aboriginal Land Council sought that the City of Sydney provides Crown Land or City-owned sites to MLALC for local Aboriginal community needs of culture, health wellbeing, housing and business.
- The Metropolitan Local Aboriginal Land Council asked that the City of Sydney support addressing the issue of underpayment of NSW Aboriginal Land Rights fund of \$500 Million in perpetuity for all Freehold, Leasehold, Pastoral, National Parks, State Forests, Reserves and Parks as well as mineral and water

Advocacy/leadership/influence

- Encourage the City of Sydney to take on the hard issues and use position to influence other organisations including other councils and government departments
- Work with other authorities who have ownership over Crown Land parcels
- Advocate and work at local, state and federal levels

Barriers

Several existing barriers to First Nations peoples cultural and spiritual use of Crown land were raised that the community want to see resolved. These include:

- Red-tape constraints to the economic use of spaces
- Barriers to the practice of living culture.

It is proposed that the City of Sydney continue to engage with the First Nations community to explore avenues to pursue the above principles and actions.

Section 5 of this plan details a series of "Community Guiding Principles". It is proposed that ongoing management of Crown and community land pursue these principles.

Specific feedback related to Prince Alfred Park

The engagement report identifies the following outcomes specifically related to the subject site.

What we heard - Specific POMs snapshot:

Prince Alfred Park, Surry Hills



Number of people who commented on this park:





people completed the online survey for Prince Alfred Park.

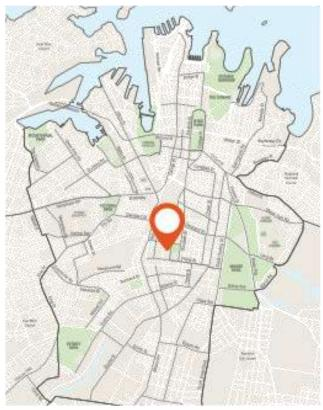




people participated in the community pop-ups at this park.

Current visitation to Prince Alfred Park

- Respondents were more likely to live nearby Prince Alfred Park (75%; 6 respondents). This was followed by respondents who work nearby (38%; 3) and visit the area (25%; 2).
- Half of survey respondents visit the park weekly (50%; 4), followed by respondents who visit daily (25%; 2)
- The majority of respondents usually visit Prince Alfred Park in the early morning (before 9am) (63%; 5). This was followed by in the afternoon (12pm - 4pm) (50%; 4) and afternoon/evening (6pm - 9pm) (38%; 3).



Prince Alfred Park, Surry Hills

What people value about Prince Alfred Park

Overall

Across engagement, participants were asked to choose what they value most about Prince Alfred Park.

As shown in Table 66, the top values as indicated by all engagement participants were it's a peaceful place (69%; 11 participants) and its beauty (44%; 7).

This was followed by:

- It's well maintained (38%: 6)
- It's a relaxing place (38%; 6), and
- It's buzzing atmosphere (38%; 6).

Survey

Top values as indicated by survey respondents were:

- It's a peaceful place (50%; 4 respondents)
- Its beauty (38%; 3), and
- Its nature and natural elements (38%; 3).

Other reasons why respondents value Prince Alfred Park include it is well designed, picnics, swimming and it is unceded Aboriginal land.

Pop-up

Top values as indicated by pop-up participants were:

- It is a place for community (88%; 7 participants)
- Its beauty (50%; 4), and
- It's well maintained, it's a relaxing place its buzzing atmosphere and it's a fun place (50%; 4 respectively).

Participants also told us they value Prince Alfred Park for its large space, close proximity to cafes, offers lots of facilities, the skate park, it is multipurpose, and one participant indicated they value their childhood memories of Prince Alfred Park.

Table 6 - What do you value most about this place? Choose up to 5

Values	Survey		Pop-ups		Total	
values	#	%	#	%	#	%
It's a peaceful place	4	50	7	88	11	69
Its beauty	3	38	4	50	7	44
It's well maintained	2	25	4	50	6	38
It's a relaxing place	2	25	4	50	6	38
Its buzzing atmosphere	2	25	4	50	6	38
It's a fun place	0	0%	4	50	4	25
It's a place for community	1	13	3	38	4	25
It feels safe	2	25	2	25	4	25
Its nature and natural elements	3	38	1	13	4	25
Its diverse landscape	1	13	2	25	3	19
It's a place for sport	0	0	3	38	3	19
It's interesting	2	25	0	0	2	13
It's friendly and welcoming	1	13	1	13	2	13
It's family friendly	1	13	1	13	2	13
It's accessible	0	0	2	25	2	13
Its views	2	25	*	*	2	13
It's a cultural place	1	13	**	**	1	6
Its history & heritage	0	0	1	13	1	6
It's a spiritual place connecting to a sense of Country	0	0	0	0	0	0
It's an iconic place	0	0	0	0	0	0
Its formal/traditional design	0	0	0	0	0	0
Other (please specify)	4	50	4	50	8	50
Total participants (#) 8 8 16						

"Pre-COVID when we were in the office, a few of my colleagues and I would have lunch in the park or walk a lap or two during our lunch break. Now a resident of the area, I like the park for exercise, I use it as a walking route to get through to the city - I particularly appreciate that it is well lit as I walk through in winter and its still busy with people and feels safe."

- Survey respondent

"It good to have a park dedicated to sports. It lets other parks be quieter and more relaxing."

- Survey respondent





 $[\]ensuremath{^{**}}\xspace$ This value was not an option on the pop-up boards

Current activities at Prince Alfred Park

Overall

As shown in Table 77 fitness training or classes (69%; 11 participants) is the most popular activity participants do at Prince Alfred Park, and received the top vote across consultation type.

This was followed by meeting with friends and walking through to get somewhere else (63%; 10 respectively).

Survey

38% or 3 survey respondents indicated the most popular activities they currently do at Prince Alfred Park are fitness training or classes and walking through to get somewhere else.

This followed meeting with friends (25%; 2) and cycle, scoot or skating (25%; 2).

Other activities survey respondents currently do at this park include swimming at Prince Alfred Park Public Pool (3 comments).

Pop-up

100% or 8 pop-participants indicated the most popular activities they do at Prince Alfred Park are:

- Fitness training or classes
- Meet with friends
- Walking or running for exercise
- · Sitting and relaxing, and
- Attend sporting events.

Other activities pop-up participants do at Prince Alfred Park include using the play equipment (1 comment).

Future activities at Prince Alfred Park

One participant indicated they would like to watch wildlife and enjoy nature much more in the future.

One pop-up participant would like to see a rainbow path, and one pop-up participant indicated they do not want a rainbow path in Prince Alfred Park.

"I like to have a picnic after the kids swim class."

- Survey respondent

Table 7 - What are the main activities you do here?

Activities	Survey		Pop-ups		Total	
Activities	#	%	#	%	#	%
Fitness training or classes	3	38	8	100	11	69
Meet with friends	2	25	8	100	10	63
Walk through to get somewhere else	3	38	7	88	10	63
Walking or running for exercise	1	13	8	100	9	56
Sitting and relaxing	1	13	8	100	9	56
Attend sporting events	1	13	8	100	9	56
Cycle, scoot or skate	2	25	6	75	8	50
Picnics and BBQs	0	0%	7	88	7	44
Eat lunch	1	13	5	63	6	38
Walking the dog	0	0	6	75	6	38
Watching the world go by	0	0	6	75	6	38
Informal games and sports	1	13	4	50	5	31
Playing with kids	1	13	3	38	4	25
Sight-seeing/enjoying the views	1	13	3	38	4	25
Enjoying nature	1	13	2	25	3	19
Attend cultural/ community events	1	13	0	0	1	6
Formal team sports	1	13	0	0	1	6
Other (please specify)	4	50	0	0	4	25
Total participants (#)	8		8		16	

"I would like for there to be a basketball hoop somewhere within this catchment so my friends and I can play basketball. This would also benefit others in the area with the same interests."

- Survey respondent



Additional comments about Prince Alfred Park

Survey respondents and pop-up participants were asked if there was anything else they would like to share about Prince Alfred Park, with comments including:

- Improved maintenance and increased shade at the playground (3 comments)
- Access to amenities including water bubblers
- Increased natural spaces for passive recreation
- Increase landscaping and regeneration of grassed areas
- Recognise Aboriginal peoples continuing connection to country
- Engage, involve and collaborate with First Nations People in decision-making and future management of Crown Lands
- Improved safety
- Improve noise pollution
- · More diversity in native trees and grasses, and
- Expand path to accommodate walkers and cyclists.









Land description

Location and description

Prince Alfred Park is bounded by Chalmers Street to the east, Cleveland Street to the south, State Rail Authority railway lines and workshops to the north west, St Andrews Greek Orthodox Church in the south west corner, and the Inner Sydney High School in the south eastern corner.

Additional focal points located near the park include the Australia Post Headquarters on Cleveland Street, Cleveland House on Chalmers Street and the entrance to the Devonshire

Tunnel to the north of the Railway Institute Building.

The park is a significant element of the City of Sydney's open space network and forms the southern extent of a north-south corridor between the site and the Botanic Gardens. Prince Alfred Park remains the only major park within Sydney generally unaffected by overshadowing from adjoining development.

The table below summarises key land information for Prince Alfred Park. A Site Plan has been provided on page 18, refer to **Figure 2**.

Table 1. Summary land information

Item	Description				
Site Name	Prince Alfred Park				
Address	103 Chalmers Street, Surry Hills				
Ownership	Crown (The State of New South Wales)				
Crown Reserve No. purpose and gazetted date	Dedication 500038, Public Recreation, 22/12/1865				
Zoning	RE1 Public Recreation				
Area	72,604.18 m ² / 7.26 Ha				
Lot & DP	Lots 21-22 DP 594873, Lot 24 DP 637261 and Lot 1 DP 874757				
Restrictions / easements	DP553858 Easement for underground cables (3.048m wide & variable width) appropriated by Dept of Railways (at NW & N boundaries of park) DP626433 Easement for Railway Transit (Eastern Suburbs Railway) Lot 25, DP847624 Acquisition of interest in land – lease to State Rail Authority (Airport Line)				
Community land categorisation	General Community Use / Park / Sportsground				

Item	Description
Condition of land	refer to Table 2 for Condition Summary

Figure 2. Site Plan



Heritage and culture

Overview - recreational role and design

The land Prince Alfred Park is situated upon was dedicated for Public Recreation in 1865.

The park lies on the traditional lands of the Gadigal people and records indicate First Nations peoples continued to live here up until the 1850's, prior to the development of the park.

In pre-colonial times, the park site was covered by native vegetation traversed by a tributary of Black Wattle Creek that drained into Sydney harbour at Glebe.

In 1865, the area was one of the first in the city to be dedicated for public purpose and was known as Cleveland Paddocks Reserve.

The park is a significant example of a Victorian era park within the city and the first public open space in Australia laid out for holding large exhibitions in the English style.

The reserve became the location of Sydney's first Agricultural Society Show in 1869, and as the place where the Intercolonial Exhibition took place in 1870. In the late 1860's, the reserve was renamed Prince Alfred Park to commemorate the visit of the Duke of Edinburgh to the colonies in the late 1860's.

During the life of the Exhibition Building (1870-1954) the park performed a major public function as a venue for important events and exhibitions. In 1954, the exhibition building was demolished and the building of a series of public recreation facilities commenced.

Trees and elements of the layout from the original 1870 plan of the park still exist on the site today including Moreton Bay Fig trees arranged as an informal row along the boundaries. Other tree plantings can be traced to the inter-war period.

The current form of the park reflects many adaptations to meet the changing fashions and requirements of the local, city-wide and state communities. The core area of the park has successively hosted agricultural shows, intercolonial exhibitions, public celebrations, concerts and fairs, circuses, military uses and war museum storage and continues to be a place that hosts large community gatherings.

Facilities established in the park have included children's playgrounds, tennis courts, roller and ice-skating rinks, and public swimming pools.

A major refurbishment of the pool and general park facilities was undertaken in more recent years with works completed in 2013.

Heritage Context

Listed heritage item:

Sydney LEP # I1406— 'Prince Alfred Park including fence, tree planting, ground and coronation centre'.

In the vicinity of multiple SHR items including:

- Cathedral of the Annunciation of Our Lady (SHR No. 01881)
- Cleveland House (SHR No. 00065)
- Railway Institute Building (SHR No. 01257)
- Sydney Terminal and Central Railway Stations Group (SHR No. 01255)

History

The "Eora People" was the name given to the coastal Aborigines around Sydney. Central Sydney is therefore often referred to as "Eora Country". Within the City of Sydney Local Government Area, the Traditional Owners are the Gadigal and Wangal bands of the Eora. There is no written record of the name of the language spoken and currently there are debates as whether the coastal peoples spoke a separate language "Eora" or whether this was a dialect of the Dharug language.

Prior to the arrival of Europeans in Australia, the area that was later to be known as Prince Alfred Park contained a tributary arm of Black Wattle Creek that drained into Sydney Harbour. The vegetation of the area was strongly influenced by topographic features and the presence of two distinct geologies: the Wianamatta Shales and Quaternary Sand Deposits. Early in the 19th century the park remained as undeveloped government paddocks surrounded by various land grants. The first house associated with the paddocks was Cleveland House (c. 1824, also a listed heritage item). The house addressed the paddocks from the east.

Following colonisation, Sydney's Aboriginal population had been pushed to the fringes of the fledgling colonial settlement as the land's natural resources were appropriated as property of the Crown for the colonial enterprise. Trees were

cleared, land was apportioned and fenced, new circulation patterns were established, and buildings and other infrastructure were constructed. The timber, water, stone, plants and animals that Aboriginal people had managed and relied upon for millennia were suddenly being used for entirely different purposes. Where they could, Aboriginal people continued to access their resources and adapted their lives around the new arrivals. Aboriginal people found themselves having to move away from their traditional camping grounds around Svdnev Cove at The Domain Woolloomooloo. Displaced from their Country impacted significantly by introduced diseases and violent encounters, communities formed new camps and communities. Cleveland Paddocks (also known as the government paddocks) offered a place where Aboriginal people could continue to camp until the mid-**19**th **century.** Aboriginal people maintained their connections to their home Country and lived here, west of the city centre, until the coming of the railway in 1850 and the subsequent use of the park as the showground for the Agricultural Society. On 12 June 1890, the Sydney Echo reported that the Cleveland Paddocks reserve was 'a favourite camping place for the blacks', but 'by degrees the camps were driven back to Waterloo and Alexandria'.

Towards the mid-19th century with the growth of the city, development began to surround the paddocks and the potential for the Cleveland Paddocks (as they had become known) as a significant urban park was increasing. The first major historical event associated with Cleveland Paddocks was the initiation of the first railway in Australia in 1850. The rail line to Parramatta with associated station and workshops was opened on the western portion of Cleveland Paddocks in 1855. The land grant to the railways isolated an almost triangular portion of the paddocks to the east. This land was to become Prince Alfred Park. By 1856, St. Paul's Anglican Church was completed and the **Cleveland Street Public School was initiated** on portions of land resumed from the paddocks.

On 22 December 1865, the remaining portion of the paddocks was dedicated as a reserve for public purposes. At this time, the reserve was an open field with a small handrail bridge that crossed the water course and an old timber fence that separated the reserve from Cleveland

Street. The reserve was called Prince Alfred Park to commemorate the visit of the Duke of Edinburgh, Prince Alfred, to the Australian colonies in the late 1860's. The Albert Cricket Club, one of the city's early cricket clubs that had been located at Hyde Park from 1840's, and moved to Prince Alfred Park by the 1860's.

In 1869, the NSW Agricultural Society began planning an exhibition in Prince Alfred Park. In 1869, Benjamin Backhouse (1829-1904), ardent social reformer, politician, and the architect for the NSW Agricultural Society, laid out Prince Alfred Park and designed temporary buildings for the 1870 Agricultural Society Intercolonial Exhibition. The main exhibition hall designed by the City Engineer was 250 feet in length and 180 feet in width, with a gallery around the entire interior of the hall. The layout of the park for the Exhibition was published in The Illustrated Sydney News on 6 July 1870 as a full page plan. Benjamin Backhouse's layout for the park involved the use of large amounts of fill for the installation of curvaceous paths, terraces and shrubberies. The park's landscape design reflected European influences and represented a significant shift in the civic aspirations for public open space as the city's green lungs and for amusement, recreation and leisure. Exhibitions were held yearly in the park until 1881 when the Agricultural Society moved its shows to Moore Park. Various events continued to be held in the Exhibition building. From the 1880's Prince Alfred Park was often used for circus performances and a 'Big Top' was a familiar landmark on the site. Fitzgerald Bros Monster Combined Shows including Hagenbeck's Carl **Famous Zoological Circus and Menagerie featured on** the site over the festive season in 1897-98.

The structure of park planting follows a typical late nineteenth century model using Moreton Bay Figs (Ficus macrophylla) as the dominant park element, arranged as an informal row along the boundaries. This approach was promoted by Charles Moore (Director, Royal Botanic Gardens between 1848-1896). Prince Alfred Park has been overlaved with several other phases of planting throughout the twentieth century. The central avenue of London Planes (Platanus x acerifolia) Brush Box (Lophostemon and confertus) are likely to date from Inter-War period planting schemes (c. 1915-1940). Similarly, the mixed exotic palms located along the northern boundary of the park, including

Washington Palms (Washingtonia robusta) and Canary Island Date Palms (*Phoenix canariensis*) would date from this period. This latter planting phase is generally supportive of the park's contextual character and other scheduled significant trees.

The park was in urgent need of maintenance by the beginning of the 20th century. Under the "City Beautifying Scheme" the park was upgraded, and new avenues of trees planted. In 1907, the Sydney Exhibition Building was leased to Sydney Skating Rink Pty Ltd.

By the late 1920's, public recreational facilities were being developed in the park to meet the needs of city residents and workers. These included tennis courts, a tennis pavilion and a children's playground, opened in 1937. Images in the City of Sydney Archives depict workers constructing internal walls within the park in the 1930's.

The Sydney Exhibition Building fell into disrepair during the 1930's and was demolished in 1954. On the site a swimming pool and ice rink were erected in 1958. The rink was later enclosed by a substantial catenary structure. The ice rink became derelict after its closure in 1985 and demolished around the mid-1990's.

In more recent years Prince Alfred Park has undergone an extensive upgrade. In 2004 the pool and surrounding park were identified by the City of Sydney for major revitalisation. Architects Neeson Murcutt and landscape architect, Sue Barnsley Design, redesigned the pool upgrade to be enveloped within a reimagined contoured native grass landscape, reinterpreting the historic vista from Cleveland House. The pool upgrade was the recipient of many design awards and prizes.

Statement of Significance

On First Nations Country, the area known as Cleveland Paddocks is recorded as being used by Aboriginal people as a camping place until the mid-19th century. People camping there were dispossessed by the construction of the railway in 1850. Aboriginal people at Cleveland Paddocks were depicted by John Rae, a self-taught artist and Town Clerk of Sydney 1843-53, and their relocation to adjacent suburbs was reported on in local media.

The area today dedicated as Prince Alfred Park is historically significant as the location of the first Agricultural Society Show in 1869, and as the place where the Intercolonial Exhibition took place in 1870 which was part of global phenomena of spectacle and display of industry, science, technology and produce. Aspects of the design and layout combined with mature vegetation evidence important historical events and influences. The park has aesthetic significance with remanent features of an early designed landscape and is also of social significance. The park has historical associations with the NSW Agricultural Society and with Benjamin Backhouse, architect. The collection of trees is considered to have group significance at the City/ LGA level in terms of aesthetic, historic, social and botanic values. There are also individual specimens which are significant at the local level.

As a multi-award winning public project, the Prince Alfred Pool redevelopment has demonstrated its significance as an example of excellence in contextual design that interprets the history and spirit of the place.

Key Features

Key elements of the park include:

- Swimming pool
- Children's play ground
- Sports courts and fitness equipment
- Recreation centre

Elements of significance:

- Victorian layout
- Remnant extant sandstone and wrought iron palisade fence
- Former Coronation building (Community tennis building)
- Mature / early plantings including trees listed on the City of Sydney Significant tree register
- 15 Moreton Bay Fig (Ficus macrophylla)
- 2 Queensland Kauri Pine (Agathis robusta)
- 1 Coogera (Arytera divaricate)
- 1 Port Jackson Fig (f. glabrescens)
 (Ficus rubiginosa f. glabrescens)
- 6 Canary Island Date Palm (Phoenix canariensis
- 16 Brush Box (Lophostemon confertus)
- 10 London Plane (Platanus x acerifolia

Environment and landscape

The following descriptions have been derived from the Prince Alfred Park Draft Plan of Management and Master Plan 2005.

Pre-Existing Characteristics:

The pre-1788 the landscape supported native vegetation, and a small tributary of Blackwattle Creek which flowed into Black Wattle Bay. According to Benson and Howell (1990:66), the area would have been typified by a Turpentine-Ironbark forest prior to clearance on the shale slopes with the Eastern Suburbs Banksia Scrub on the sandy areas and sedgelands in poorly drained depressions. The original vegetation was likely to have been cleared before 1840.

Physical Characteristics:

Landform, soils and drainage

The Prince Alfred Park Draft Plan of Management 1993 contained detailed information on the site's physical geography, geology, and landscape history, which is summarised below:

The underlying bedrock of the park is the Ashfield Shale, a member of the Triassic Wianamatta group of sedimentary rocks. Covering this is a layer of windblown sand in the southern half of the park.

The surface features of the park have been altered on a number of occasions, beginning in 1870 with cutting and filling to create a level site for the exhibition building.

After 1880, it is thought that the park may have become partly derelict and part of it was used as a tip. Low lying areas were prone to flooding, and fill was dumped into the hollow from construction of Central Railway around 1900. More filling was thought to have occurred during the construction of the railway tunnels, when there was a works office located in the southwest corner of the park. Later filling is associated with demolition of the exhibition building, construction of the swimming pool and construction of a retaining wall along the boundary with the railway.

The result of filling is a largely artificial and inconsistent soil profile. The Draft Plan of Management 1993 identified that the surface soil (sandy to loamy top dressing) covers a patchwork array of other fills.

The presence of an impermeable layer under topsoil is usually the main reason for poor drainage.

Replacement of ageing trees, or new tree planting in the future may be a problem where conditions unfavourable. are Establishment in the surface top dressing should not be difficult, but the underlying fill is often unsuitable for root growth. Construction of additional pathways and/or buildings and related structural integrity is an issue to be considered. There has been past issues with subsidence of fill material, possibly caused by water movement or rotting trees at depth creating cavities. The area most likely at risk is the flat area south and west of the swimming pool. Bedrock lies at relatively shallow depths under the pool, and the area to the north, and the ridge along Cleveland Street is also less likely to be subsidence prone.

Vegetation

Prince Alfred Park is characterised by its mature tree plantings and open grassed areas with relatively few garden beds and formal gardens. The planting structure of the park broadly comprises boundary, avenue, grove and

specimen planting with a strong component of exotic deciduous species.

The planting layout of the park dates back to 1870, and the construction of the Exhibition Building. Substantial changes to the planting layout have occurred in the early 1900's, 1954 and 1986-89.

A detailed tree assessment was undertaken in 2004 as outlined in the Draft Plan of Management 2005 and identified the general condition of the existing tree canopy and the preferred management and maintenance strategies. The assessment found the overall health and condition of the mature trees in the park was good, with the exception of a few of the mature Moreton Bay Figs located along the Cleveland Street boundary which are showing a decline in vigour. Recommendations included replacement plantings be undertaken between the existing figs to reduce the impact of their removal at the end of their safe useful life expectancy (10-20 years' time). Creation of a mulch zones around significant trees was also recommended to reduce maintenance impacts on tree trunks and to help alleviate psyllid infestations.

Landscape and visual character

The park landscape is characterised by expansive grassed open spaces with mature trees planted in avenues and groves.

The Draft Plan of Management 2005 identified and expressed the landscape in four main character areas:

- The northern zone with the Chalmers Street entry, which has a cultural heritage character incorporating some formal park elements and mature palm trees
- The swimming pool zone which incorporates a major built form constructed on a level pad (remodelled in 2012) and separate from the remainder of the park by fencing and landform
- The utilitarian zone on the western border, which has a varied character related to the buildings, fences and enclosures for tennis and basketball courts
- The southern formal park zone, which has formal park elements and is dominated by large trees with some historical character.

Views into the park are available along two of the boundaries, those being on Chalmers Street and

Cleveland Street. The Cleveland Street frontage is particularly attractive as part of the streetscape experience for traffic on this major corridor. Internal views through the park are available north-south along the pathway that extends past the tennis courts, and east west in various locations. The pool enclosure provides partial screening to views from adjoining areas and visual linking of the northern and southern zones. Significant views, notably to the city skyline are available from the southern boundary areas (Cleveland Street) looking north.

A range of built forms within and adjoining the park influence its character. The low rise and heritage structures on Cleveland and Chalmers Streets provide a sense of containment along the eastern and southern sides of the park. The Inner Sydney High School, St. Andrews Greek Orthodox Church and the Railway Institute Building have frontages adjoining the park edges.

The tennis courts along the western boundary provide a source of activity in the western area of the park. The State Railway Authority Workshops and railway yards along the western boundary have no frontage onto the park, are set down in level and therefore have minimal effect on the parks character. Potential future aerial development of these adjoining sites could impact Prince Alfred Park. Of particular importance is the potential impact of overshadowing or impact on views to the city.

Access and Circulation

Prince Alfred Park is easily accessible by public transport with Central Station located a short distance to the north and bus stops located along Cleveland and Chalmers Streets. The park is surrounded by two busy road corridors with formal pedestrian crossings available at a number of intersections.

There is a well-established pedestrian and cycle path network throughout the park. Upgrade works since 2005 have refurbished paths and rationalised circulation routes. The shared path route from Cleveland Street to the northern end of the park at Chalmers Street is very well used by commuters from surrounding areas. The park's path network is commonly used by residents south of the park, who use it as a connection route to the Sydney CBD or Central Station.

Park regulations restrict vehicle access into the park to service and emergency vehicles. These

vehicles can access the park from an entry on Chalmers Street opposite Belvoir Street.

Reserve development

Key Milestones:

- Dedicated for Public Recreation in 1865
- Exhibition building built 1870, park and initial plantings established
- 1900's park upgrades and new plantings
- 1920's public recreational facilities were being developed
- First swimming pool in park built 1958

Completed capital works:

Major park upgrades and refurbishment of facilities completed in 2012/13

Past studies and plans include:

- Prince Alfred Park Draft Plan of Management and Master Plan 2005
- Sports Centre Feasibility Study 1996
- Prince Alfred Park Draft Plan of Management 1993
- Prince Alfred Park Recreation Feasibility Study 1992

Reserve purpose and community use

Crown Reserve Purpose

Crown land is to be used for the original purpose for which it was dedicated or reserved. Multiple uses of reserves are encouraged, where those uses are consistent with the original purpose of the Crown reserve.

The public purpose for Prince Alfred Park Crown reserve is **Public Recreation**.

Community usage

The park meets many of the criteria for being a well-used and much loved urban open space. It is central to well-populated residential and commercial precincts and provides swimming and sporting opportunities, places to sit in comfort, areas for socialising and places for children's play. It also provides contact with green space and spaciousness (essential in a highly built-up area) and provides a pleasant environment and experience for people just 'passing through'.

The park attracts intensive sport use (tennis, basketball, swimming) and provides for informal active recreation; fitness training groups; ball games; off-leash dog walking; pedestrian and cycling access; picnics and BBQs; children's play.

Recent user intercept surveys undertaken for the Crown Reserves Plan of Management in 2020, indicate that the most popular activities undertaken in the park by respondents were:

- Fitness training or classes
- Meeting with friends
- Walking through to get somewhere else
- Walking or running for exercise
- Sitting and relaxing
- Attend sporting events

75% of survey respondents were likely to live nearby the park and over half of respondents would visit the park on a weekly basis. While the majority of respondents would visit in the early morning (before 9am) the survey indicated the afternoon and evening were also popular times.

Facilities

Park upgrades and refurbishment of facilities completed in 2012/13 have improved the quality of visitor facilities – the provision of modern swimming facilities, improved pathways, furniture and lights, adequate cleanliness, maintenance and high levels of safety/security all contribute to provide an attractive and well used park.

The pool, open year round is the City of Sydney's first heated outdoor pool that is fully accessible with a ramp into the water. Facilities include a splash deck for toddlers, new café, bleachers, umbrellas, sky-lit change rooms, shaded areas and landscaped space. The pool complex includes and native grass green roof and public art 'chimneys'.

Fitness stations can be found throughout the park, basketball players can shoot hoops on two courts and an extra half-court while the five new tennis courts are made of Plexicushion.

The 7.26 hectare park offers plenty of green space, benches to sit and relax, an off-leash area for dogs, new barbecue and picnic areas have been built with custom-designed tables and seating.

Two play spaces include playgrounds with seesaws, swings and custom-made equipment. A 1km exercise circuit with an accessible path caters for joggers, walkers, prams and wheelchairs.

An underground storm water reuse system aims to supply 95% of the park's water.

Event use of the park

Prince Alfred Park has been a venue for a variety of events from small scale community focused events to larger scale gatherings and festivals. The types of events have included charitable

fundraisers, community consultation, festival, filming - low impact, live performances, promotional events, and sporting events. There are a number of recurring events which include the Big Red Kidney Walk, May Day Parade and Family Fun Day. Attendance at these events can be up to 10,000 people. The City of Sydney registered a total of 41 events between 2015-19.

The park has also been host to occasional significant community gatherings such as the 2017 gathering of more than 30,000 people in the park to await the result of the Australian marriage equality postal survey.

Table 2. Usage and condition of facilities and improvements

Item	Usage	Condition assessment (source / reference)
Heated Outdoor Swimming pool	General public	Good (2)
Swimming pool, amenities, café, toddler splash deck, bleachers, umbrellas, change rooms	General public	Good (2)
Tennis courts (5 no. Plexicushion)	General public	Average (3)
Basketball courts (2 plus half court)	General public	Good (2)
Outdoor fitness stations	General public	Good (2)
Coronation Recreation Centre	General public	Average (3)
Play spaces	General public	Good-Poor (2-4)
1km exercise circuit	General public	Good
Underground storm water reuse system and filtration system	n/a	Good
Energy efficient park lighting	n/a	Good
Public art – Shades of Green	n/a	Good (2)
BBQ / picnic facilities	General public	Good
Off-leash dog area	General public	Good

Item	Usage	Condition assessment (source / reference)
Public Toilets	General public	Good
Park Furniture - drinking Fountains	General public	Good
Park Furniture – seating	General public	Good
Park Furniture – seating	General public	Good
Footpaths	General public	Average - Good
Shared Path	General public	Good

^(#) City of Sydney asset assessment - other assessments by general observation for PoM

Table 3. Existing leases and licences

Lease / licence	Crown Reserve / Lot and DP	Lease / licence holder	Date commenced Date expiring Term	Purpose / Comments
Short-term licence	D.500038 / part Lot 1 DP874757	Department of Education (Inner Sydney High School)	12 months	Use of park for breakout and activity area during school hours
				Licence is yet to be executed

3. Legislative context

Ownership and management

Prince Alfred Park is a Crown reserve owned by the State of New South Wales. The City of Sydney is the Crown land manager responsible for the management of the Crown reserve. Refer to **Section 2**, pages 16-17 for further property details.

Relevant legislation

Crown Land Management Act 2016

Crown land is governed by the Crown Land Management Act 2016 ("CLM Act"). Historically, reserve trust managers were appointed as the custodians of Crown reserves. Upon the introduction of the CLM Act in 2018, the reserve trust regime was abolished. The management of Crown reserves is now delegated to Crown land managers, many of which are local councils.

The Objectives of the Crown Land Management Act 2016 under section 1.3 are identified as:

- Provide for the ownership, use and management of the Crown land of NSW
- Provide clarity concerning the law applicable to Crown land
- Require environmental, social, cultural heritage and economic considerations to be considered in decision-making about Crown land
- Provide for the consistent, efficient, fair and transparent management of Crown land for the benefit of the people of NSW
- Facilitate the use of Crown land by the Aboriginal people of NSW because of the spiritual, social, cultural and economic importance of land to Aboriginal people and, where appropriate, to enable the comanagement of dedicated or reserved Crown land
- Provide for the management of Crown land having regard to the principles of Crown land management.

State Environmental Planning Policy – Infrastructure 2007

The State Environmental Planning Policy (Infrastructure) 2007 ("ISEPP") aims to facilitate the effective delivery of infrastructure across NSW. The Infrastructure SEPP assists local government and the communities they support by simplifying the process for providing essential infrastructure.

The ISEPP has specific planning provisions and development controls for 25 types of infrastructure works or facilities including roads, emergency services, electricity delivery, parks and other public reserves and telecommunications networks.

The ISEPP outlines the planning rules for such works and facilities, including:

- Where such development can be undertaken
- What type of infrastructure development can be approved by a public authority under Part 5 of the Environmental Planning and Assessment Act 1979 ("EP&A Act") following an environmental assessment (known as 'development without consent')
- What type of development can be approved by the relevant local council, Minister for Planning or Department of Planning under Part 4 of the EP&A Act (known as 'development with consent')
- What type of development is exempt or complying development.

Of relevance to Prince Alfred Park is Clause 65 that specifies that development for any purpose may be carried out without consent if the development is for the purposes of implementing an adopted Plan of Management. The clause also lists a range of ancillary development activities permitted without consent.

Clause 66 provides for a range of exempt development activities within a public reserve such as the construction, maintenance and repair of walking tracks, boardwalks, stairways, gates, seats shelters and shade structures.

Applicable planning controls for the reserve

Environmental Planning and Assessment Act 1979

Local Environmental Plans are statutory planning tools that set controls over development in the area to which they apply and are one of the main instruments for implementing the EP&A Act. They contain zoning controls as well as controls for heritage conservation areas and protected areas, amongst other matters.

Prince Alfred Park is zoned **RE1 – Public Recreation.**

1 Objectives of zone

- To enable land to be used for public open space or recreational purposes
- To provide a range of recreational settings and activities and compatible land uses
- To protect and enhance the natural environment for recreational purposes
- To provide links between open space areas
- To retain and promote access by members of the public to areas in the public domain including recreation facilities and waterways and other natural features

2 Permitted without consent

Environmental protection works

3 Permitted with consent

Aquaculture; Boat launching ramps; Boat sheds; Charter and tourism boating facilities; Centrebased child care facilities; Community facilities; Electricity generating works: Emergency services facilities; Environmental facilities; Food and drink premises; Horticulture; Information and education facilities; Jetties; Kiosks; Marinas; Markets: Recreation areas: Recreation facilities (indoor); Recreation facilities (major); Recreation facilities (outdoor); Registered clubs; Research stations; Respite day care centres; Roads; Roadside stalls; Signage; Water recreation structures; Water recycling facilities; Water supply systems

4 Prohibited

Any development not specified in item 2 or 3.

Native Title

On Crown land, Native Title rights and interests must be considered unless Native Title has been extinguished, surrendered, or determined by a court to no longer exist.

Dealings in land or water that affect (impair or extinguish) Native Title are referred to as 'Future Acts' and these acts must be done in compliance with the Native Title Act 1993 (Cth) ("NT ACT"). The NT Act specifies procedures that must be followed before future acts can be done legally.

Some examples of acts which may affect Native Title on Crown land managed by the City include:

- The construction of new buildings and other facilities such as toilet blocks, walking tracks, tennis courts, grandstands and barbecues
- The construction of extensions to existing buildings
- The construction of new roads or tracks
- Installation of infrastructure such as powerlines, sewerage pipes, etc.
- The creation of an easement
- The issue of a lease or licence
- The undertaking of major earthworks.

On Crown land, a future act undertaken by the City which is not covered by one of the Future Act subdivisions of the NT Act will be invalid.

Section 8.7 of the Crown Land Management Act 2016 requires that written Native Title Manager advice is required before a council Crown land manager does any of the following:

- Grants leases, licences, permits, forestry rights, easements or rights of way over the land
- b. Mortgages the land or allows it to be mortgaged
- c. Imposes, requires or agrees to covenants, conditions or other restrictions on use (or removes or releases, or agrees to remove or release, covenants, conditions, or other restrictions on use) in connection with dealings involving the land
- d. Approves (or submits for approval) a plan of management for the land that authorises or permits any of the kinds of dealings referred to in paragraph (a), (b) or (c). Accordingly, Native Title Manager advice must be

obtained prior to the approval (or submittal for approval) of a PoM that allows a dealing in (a)–(c) and the execution of any lease, licence, permit, etc. that may be authorised under that plan.

The City of Sydney's Native Title Manager has been and will continue to be consulted in all relevant aspects of Native Title pertaining to the land that is covered by this Plan of Management.

Heritage management

The planning and management of Prince Alfred Park must recognise and adhere to the requirements applicable to Local heritage listings.

4. Strategic context

Past planning and management

Planning and management directions have been established for Prince Alfred Park through past master planning and plans of management (1993 and 2005). This Plan of Management references the Master Plan 2005 and subsequent park design work as the current planning direction for Prince Alfred Park and supersedes the Plan of Management 2005.

Key strategic directions

The following guiding strategic directions are summarised for the planning and management of Prince Alfred Park.

Overall Vision:

Prince Alfred Park is to be conserved and improved as a unique and significant place within the City of Sydney's public domain providing structured and unstructured recreation opportunities and access to a variety of users.

Strategies and Planning Principles:

Several key 'planning principles' were derived from the Plan of Management and Master Plan 2005 strategies and provide the basics for development of appropriate public domain planning, design, and materials strategies as follows:

- a) Reinforce and upgrade main pedestrian routes through park minimising impact on grassed open spaces
- Reduce extent of pool complex to provide extended grassed open space in the north of the park and visually link south and north park areas
- c) Consolidate activities zone to railway (west) boundary to conserve informal use of grassed areas and promote access and use through the park (and thus improve security)
- d) Integrate interpretation of site history into park improvements including:
- Creekline through the site

- Native vegetation
- Exhibition Hall and site use

The Concept Master Plan:

The Concept Master Plan represented three phases of park upgrading, itself representing Phase Three – Long Term. Works implemented by the City of Sydney from 2005 onwards have implemented a major proportion of these.

Phase One Priorities (generally complete)

- Reduction of pool complex on western side to extend grassed parkland open space
- Chalmers Street Plaza space adjoining Railway Institute as major entry to park
- Partial implementation of playspace adjoining pool complex
- Demolition of pool carpark and potential demolition of existing concrete hardstand (replacement with grass
- Refurbish Coronation Centre for community use

Phase Two Priorities (generally complete)

- Develop new pool building complex
- Implement toddlers / wading pool to pool complex
- Relocate tennis court management to Coronation Centre

Phase Three Priorities (partially complete)

- Implement Exhibition Square public space
- Creekline waterplay / sculpture
- Seating areas (complete)
- Implement fitness equipment and play area (complete) adjoining Exhibition Square
- relocated basketball courts (complete)

Demographic context

As part of the Plan of Management process Cred Consulting reviewed the demographic and recreational context of the subject reserve which provides useful background to ongoing planning and management.

Key observations are summarised following:

More residents

The City of Sydney's increasing resident population and density will result in more use and capacity pressures on all levels of the open space network, particularly the larger parks that offer opportunities for active sport.

The majority of population growth will be accommodated in various urban renewal areas. This trend will continue over the next 10-15 years.

The planning of urban renewal areas will provide opportunities to increase the open space and recreation facility network provision and provide linkages to the established open space network.

More workers and visitors

In the city centre and other concentrations of workforce population and visitors the quality of public spaces to allow people to lunch sit and socialise as well as provision of larger spaces for lunch time sport and exercise needs to be an important consideration.

Increasing density

Open space provision will be critical to the liveability of higher density urban areas by supporting community well-being, physical activity, social interaction, and a sense of space within an otherwise intensive built environment.

More lone persons

The acceptance for high density housing in order to live close to the city centre and lone person households places importance on the distribution of the open space network to ensure people have convenient access to a park that serves as a "backyard" and facilitates social interaction and recreation opportunities. Open space planning and management is an important component of the liveability and quality of high density developments.

More young and old people

The age structure profiles increasing in the city of families with young children, young adults, and older people are expected to be heavy users of open space network.

In 2041, 47% of the City of Sydney's residents will be between 18 and 34 years of age. This age group has high participation rates in active sports and recreation, and many reside in new high density urban renewal areas which suggests higher density communities could potential be very active communities and will require opportunities for physical activity and social interaction.

The open space network needs to be flexible and provide a diverse offer of recreational, social, cultural and creative activities and facilities to cater for various age, cultural and income groups.

Total population

City of Sydney is forecast to grow by 949,824 people or 37% in 2041. The highest growth will be in Green Square-City South, CBD-Harbour, Chinatown-CBD South and Redfern Street villages respectively.

Service age structure

Decrease in the proportion of 25 to 49 year old people

While the working age population will remain the largest demographic group to 2041, the proportion of this age group decreases across the Local Government Area ("LGA"). The villages with the most significant change in this age group proportion will be King Street (-5%), Glebe Point Road (-4%), Harris Street (-4%), Macleay Street-Woolloomooloo (-4%) and Oxford Street (-4%).

Increase in the proportion of 60 to 84 year old people

The proportion of people aged between 60 and 84 years is forecast to increase by 2% in 2041. While the increase in proportion of 60 to 69 year old people is consistent across all villages within the LGA, the increase in proportion of 70 to 84 year old people varies. The villages with the highest increase in proportion of 70 to 84 year old people will be Glebe Point Road (+4%), Crown – Baptist Streets (+3%), Harris Street

(+3%), Macleay Street-Woolloomooloo (+3%) and Oxford Street (+3%).

Households

The total number of dwellings in the LGA is forecast to increase by 35%. The villages that will see the highest increase in number of households are CBD-Harbour, Green Square – City South and Redfern Street. Villages including CBD-Harbour and Redfern Street with a high number of Crown lands will cater to an increasing number of households by 2041.

Household type

The overall LGA is forecast to see a high increase in households with one parent families and group households. However, there are variations in forecast household type across the villages including those within this study area:

- CBD-Harbour and Redfern Street will have a steep increase in one parent families
- Chinatown CBD South, Harris street and Crown – Baptist Streets will see a high increase in one parent families
- Oxford Street will have an increase in other families, followed by lone person households

Overnight and daily visitors

The City of Sydney is Sydney's premier metropolitan core that contains regional and village level services including retail to health, education to entertainment. The Sydney CBD and surrounds are also attractive places for tourists to visit, explore and stay overnight.

Given the diversity of offerings across the LGA, visitors are distributed to places such as Oxford Street, Kings Cross/Darlinghurst, Newtown, the Rocks, Chinatown and Central Station. Accommodation is provided throughout the LGA via short term rental accommodation as well as through traditional hotel and hostel services. The City of Sydney experiences 680,000 daily and overnight visitors for range of purposes and services including:

- Shopping
- Health and education
- Recreation and entertainment
- Accommodation
- Personal business
- Work related business.

It is forecast that this will grow to approximately 860,000 by 2036. (Source: Infrastructure Baseline Assessment, City of Sydney, 2019)

Social and cultural considerations (as per 2016 census data)

Cultural diversity

47.7% of City of Sydney population are born overseas with top countries of birth being China, United Kingdom and Thailand. Villages areas with highest born overseas rates include Chinatown and CBD South (76%), Harris Street (57.1%) and Green Square and City South (54.7%).

36.1% of City of Sydney population speak a language other than English with top languages being Mandarin, Thai and Cantonese. Village areas with highest percentage of other language speakers include Chinatown and CBD South (71%), Harris Street (47.1%) and Green Square and City South (45.9%).

Low-income households

18.2% of households in City of Sydney LGA are characterised as low-income households. Village areas with highest percentage of low-income households include Redfern Street (29.5%), Chinatown and CBD South (17.5%) and King Street (15.6%).

Socio-Economic Indexes for Areas (SEIFA Index)

City of Sydney has a SEIFA index 1,027. Village areas with lowest SEIFA scores being Chinatown and CBD South (940.2) and Redfern Street (970.2.

City of Sydney Policy and Strategy framework

The City of Sydney has developed an extensive range of policies which provide guidance to Council decision-making. A number of these influence planning and management decision-making for open space and must be referred to in conjunction with this Plan of Management.

The City of Sydney has also developed a range of strategies focused on specific issues. While strategies are high-level guideline documents and usually carry less influence than policies, they can provide important references for planning and management of open space.

Generally, policy guidance for management of specific issues shall take precedence where no guidance is provided in the plan. However, all decision-making, and ongoing management must also have regard to the conservation of the specific park values and application of the core objectives of the applicable community land category/categories.

A summary of the key policies and strategies is provided in the Appendices to this plan.

Future Policy and Strategy guidance

In addition, it is intended that future policy and strategy development should also inform specific aspects of reserve planning and management as applicable.

Community guiding principles

The City acknowledges the Gadigal of the Eora Nation as the Traditional Custodians of our local area, and we acknowledge their continued connection to Country. We pay respect to Aboriginal and Torres Strait Islander Elders past, present and emerging.

The City of Sydney has an important role as caretaker of these places. We will consciously consider these principles in the decisions we make for the Crown and community land we are responsible for. This includes how we maintain, change, and manage this land.

Aboriginal world view of Country – First Nations workshop participant

Country is our identity; spiritually, culturally, physically, and socially. We refer to Country as part of the family. We speak to Country; we sing to Country; and we dance for Country.

Increasingly we worry for Country and seek greater protection measures to carry out our cultural obligations to the land and waterways. These are our fundamental rights and cultural responsibilities in protecting country as First Nations People.

Community and place

These are the principles for our plans of management for Crown and community land. They were developed by listening to our communities – Aboriginal and Torres Strait Islander people, community gardeners, bushcare contributors, local residents, school children, city workers and visitors. And they reflect their values.

These principles are guided by the world view of Aboriginal people. They reframe our systemic relationship with the land. Since invasion, the relationship between people and land has been disrupted with little respect for the land, animals, waterways, and First Peoples. We've seen the extinction of plants and animals and damage to waterways and land. Aboriginal lives have been lost in trying to protect country. By challenging our approach in this way, we hope to cause no further harm and begin to heal.

We are on Gadigal Country

These principles founded are understanding of Country in the worldview of the Aboriginal and Torres Strait Islander peoples. This understanding of Country includes the landscape – land, water and sky, the plants and animals, and the relationship between these. Aboriginal and Torres Strait Islander people responsibility for care of Country and the continuation of these relationships. Country has this place for thousands existed in generations. Country precedes the colonial boundaries and definitions of 'Crown land'. We acknowledge the responsibility that First Nations People have in the carriage of their living cultures including access to land for practising culture. Crown and community land should bring social, spiritual, and economic benefit to First Nations People.

We commit to truth-telling and decolonisation

Gadigal Country was never ceded. In managing the Crown and Community land in Gadigal Country, we recognise the significance of this land as the site of invasion.

We work towards telling the history of these places with honesty and acknowledge the negative impacts caused to Country and to the people.

We endeavour to cause no further harm to Aboriginal people and the relationship they hold to the land.

We challenge ourselves to decolonise our approach to managing Crown and community land. This is evident in the decisions we make as we manage these places.

We value how important these places are to people's wellbeing

Crown and community land are a place of refuge and respite in an intensely urban environment. These places have cultural and community significance to many people. They are places of shared identity and pride, of community connection and celebration, and of protest and social transformation. They must be welcoming to all people and will provide equity of access to all to enjoy. We strengthen the connections between and within these places.

We are guided by Country and strive to heal and care for it

We learn about how this Country has been cared for thousands of generations. We respect the natural landforms, waterways, and endemic species. We work to heal places that have suffered degradation. We support these places to play their role in the health of the whole environment.

We protect these places for future generations

We accept our role as caretakers of these places. These places must benefit the community now and in the future. As we face a changing climate and growing population, we make decisions that prepare these places and ensure their continued health into the future.

Guiding documents

UN Declaration on the Rights of Indigenous Peoples

Principles of Co-operation with Metropolitan Local Aboriginal Land Council

City of Sydney Aboriginal and Torres Strait Islander Protocols

City of Sydney Reconciliation Action Plan 2021

City of Sydney Busking and Aboriginal and Torres Strait Islander Cultural Practice Policy

Design with Country – NSW State Architects

Basis for management

Values and roles of Prince Alfred Park

Community values and roles have guided the development of this Plan of Management. Values are the qualities and roles of Prince Alfred Park that the community wishes to protect, conserve, and enhance. These have been identified through:

- Consideration of past plans of management and master planning for the site
- Past and current community engagement
- Liaison with City of Sydney staff
- Site appraisal.

In brief, these values and roles are identified as:

1.0 Identity Character and Experiencing the Place

- A meaning of the place that resonates with Country
- A place which signposts and celebrates local, natural and cultural history
- A centrally located regional park
- A green oasis in a highly urbanised area

2.0 Access, Connections and Accessibility

- A well-connected space to adjoining neighbourhoods and to district and regional users
- Wayfinding that seamlessly aids access and use
- A place that is clear easy and safe to move around
- An appropriately lit environment
- A community destination accessible from the cycle network
- A place that is not compromised by parking and vehicle access

3.0 Community Use and Activation

- A place of green respite for local workers and adjacent residents
- Play spaces that support children and family use of park
- Spaces and facilities that support youth use of the park
- A place for daily fitness
- A place for dog walking and exercise
- A place that recognises and celebrates First Nations living culture
- A place for events
- A place that is open and usable by all members of community
- A safe place to visit day and night
- A place that provides access to public amenities
- Important aquatic facilities for the city centre and its southern fringe
- A place of mixed active and passive recreation roles for the community
- Tennis courts that provide an active heart to the park
- Outdoor courts that facilitate recreation and fitness
- Multi-use of south-eastern park as school activity / break out space during day

4.0 Facilities and Built Infrastructure

- Park elements that support park use and create an attractive character
- Underground infrastructure

5.0 Environment and Sustainability

- Resilient landscaping to future-proof our greenspaces
- Landscaping and planting that interprets the original natural environment

- A place of diverse habitats
- Places that are connected to support biodiversity
- A place that is cool, calm and comfortable in summer heat
- Established plantings which contribute to the park setting and habitat
- A place exhibiting water sensitive urban design
- A place exhibiting sustainable energy management
- A place exhibiting sustainable waste management practices

6.0 Culture and Heritage

- A place that represents Aboriginal people and their living culture
- A place which is a conservatory of natural and cultural heritage
- A place that connects the community to the city's past and present
- A place that provides a canvas for arts and culture

7.0 Management and Maintenance

- Potential future integration with Central Precinct Renewal Program
- A place which is clean, well-maintained and carefully managed
- Facilities that continue to service and meet the community's needs
- Appropriate leases and licences

Reflecting Crown reserve purpose

Under the Local Government Act 1993 ("LG Act"), all community land is required to be categorised. Where the land is owned by Crown Lands, one or more categories may be assigned that should align with the public purpose for which the land is dedicated or reserved.

The public purpose for the Prince Alfred Park Crown reserve is **Public Recreation**.

Current / existing use

In accordance with Crown Lands requirements the City of Sydney has established initial categorisations for Prince Alfred Park. The application of these categories are consistent with the way in which Prince Alfred Park is currently used and has been endorsed by Crown Lands.

Any change to the initial categorisation to support a future use should be altered via an amendment to the Plan of Management and in accordance with requirements under the LG Act.

Figure 3 maps out the community land categorisations in the context of the Prince Alfred Park.

Characteristics of the land

The physical characteristics of the land must be considered in applying community land categorisations. Land that possesses a significant geological feature, geomorphological feature, landform, representative system or other natural feature should be considered for categorisation as one of the Natural Area categories. In such a case the plan should describe the related characteristics of the land.

For Prince Alfred Park there are no site characteristics that would justify Natural Area categorisation.

Likewise, where land is of Aboriginal or historical heritage significance Council should consider whether Area of Cultural Significance is applicable. This should consider whether there are heritage listings or controls on the land that address heritage conservation. Where such protections are not afforded and a site warrants

heritage significance, the Area of Cultural Significance category may be applicable.

For Prince Alfred Park, **Section 2** describes the heritage characteristics of the land, and the applicable listings and controls. These will be considered in all management decisions related to the land. The additional layer of Area of Cultural Significance categorisation is not deemed to be required.

Proposed community land categorisations

Table 4 outlines the guidelines for categorisation as listed in the Local Government (General) Regulation 2021, Part 4 - categorisation, use and management of community land for the applicable categories to Prince Alfred Park. Under the guidelines for each category, their interpretation and application to Prince Alfred Park is explained.

In addition, the core objectives and purpose (as outlined in the Local Government (General) Regulation 2021), are also listed.

Table 4. Community land categorisation

Guidelines for categorisation and application to Prince Alfred Park

Core objectives for management

Sportsground

Land should be categorised as a sportsground under section 36 (4) of the Act if the land is used or proposed to be used primarily for active recreation involving organised sports or the playing of outdoor games.

Application

The Sportsground categorisation applies to the footprint of the tennis courts and will enable the continued use of this space for active and organised sports.

The core objectives for management of community land categorised as a sportsground are:

- (a) to encourage, promote and facilitate recreational pursuits in the community involving organised and informal sporting activities and games, and
- (b) to ensure that such activities are managed having regard to any adverse impact on nearby residences.

Park

Land should be categorised as a park under section 36 (4) of the Act if the land is, or is proposed to be, improved by landscaping, gardens or the provision of non-sporting equipment and facilities, for use mainly for passive or active recreational, social, educational and cultural pursuits that do not unduly intrude on the peaceful enjoyment of the land by others

Application

The Park categorisation applies to the residual green space (including outdoor courts) within Prince Alfred Park. The categorisation enables these spaces to be used and developed to complement social, passive and active recreational activities.

The core objectives for management of community land categorised as a park are:

- (a) to encourage, promote and facilitate recreational, cultural, social and educational pastimes and activities, and
- (b) to provide for passive recreational activities or pastimes and for the casual playing of games, and
- (c) to improve the land in such a way as to promote and facilitate its use to achieve the other core objectives for its management.

General Community Use

Land should be categorised as general community use under section 36 (4) of the Act if the land:

- (a) may be made available for use for any purpose for which community land may be used, whether by the public at large or by specific sections of the public, and
- (b) is not required to be categorised as a natural area under section 36A, 36B or 36C of the Act and does not satisfy the guidelines under clauses 102–105 for categorisation as a natural area, a sportsground, a park or an area of cultural significance.

The core objectives for management of community land categorised as general community use are to promote, encourage and provide for the use of the land, and to provide facilities on the land, to meet the current and future needs of the local community and of the wider public:

- (a) in relation to public recreation and the physical, cultural, social and intellectual welfare or development of individual members of the public, and
- (b) in relation to purposes for which a lease, licence or other estate may be granted in respect of the land (other than the provision of public utilities and works associated with or ancillary to public utilities).

Guidelines for categorisation and application to Prince Alfred Park	Core objectives for management
Application	
The General Community Use categorisation applies to the footprint of the Coronation Recreation and Prince Alfred Park Aquatic Centres. The categorisation enables these facilities to be leased/licenced for complementary commercial, social, recreational and community	

purposes.

Figure 3. Community land categorisation map



7. Review of the plan

Lifespan of the plan

If the Plan of Management ("**PoM**") is to remain relevant in the future it is essential that its implementation is reviewed on a regular basis to ensure any relevant changes are incorporated.

Changes that may need to be addressed include:

- New legislation
- Changes in community values
- Project priorities
- Inclusion of additional land
- Funding resources
- New opportunities for future upgrades.

Given that community expectations and requirements change over time, this plan also needs to have some flexibility to adapt to any changes of circumstance.

Process for review

It is recommended that the plan be reviewed in the following sequences and time spans:

Annually: monitor progress of PoM

Every five years: undertake a review of all

values based on revised analysis, issues and amended planning

legislation

review outcomes against survey information, photographic record and register of correspondence

review and amend the PoM,

where required

Every ten years: review of the PoM

Other triggers for review / update

Should a major development or works be proposed that is not represented in the authorised uses and developments listings, the PoM will require amending.

Should changes in categorisation be proposed, the PoM will require amendment, re-exhibition and the need to undertake a public hearing prior to adoption.

Part B Management of community land categories

8. General requirements

This section sets out the specific requirements for the individual management areas located within Prince Alfred Park and is applicable to all community land categories, as outlined in **Section 6** of this Plan of Management ("**PoM**").

Management Framework

A Management Framework is provided for in **Section 9** of this PoM. It provides a decision-making framework for future management of the reserves and addresses the requirements of section 36 of the Local Government Act 1993 ("**LG Act**").

Management targets

The framework sets out management targets that define a series of "desired outcomes" for the management of Prince Alfred Park. The outcomes seek to conserve and enhance the values of Prince Alfred Park and address management challenges and opportunities identified by the community and City of Sydney.

Means of implementation

In response to the identified management targets, the means of implementation define recommended strategies to be implemented over the life of this PoM.

Assessment indicators and measurement

A means of assessing the achievement of the identified management targets is provided for ongoing monitoring and evaluation.

Permitted development and use

Section 36 of the LG Act states that a PoM must expressly authorise any proposed uses and development activities on community land.

The City of Sydney encourages a wide range of uses on community land and intends to facilitate uses which increase the activation of the land, where appropriate. The use of community land is often supported by appropriate ancillary development such as playground equipment, amenity blocks or food kiosks.

The general types of uses which may occur on community land categorised as Park, Sportsground and General Community Use, and the forms of development generally associated with those uses are set out in **Sections 10-12** within this PoM.

Any proposal for the development and use of buildings, structures and spaces at Prince Alfred Park will be considered on merit and benefits to the community and balanced against physical constraints, the amenity of adjoining residents and land uses.

Restrictions on management of Crown land

The City of Sydney is the Crown land manager of the Crown reserve described within this PoM in accordance with the legislation and conditions imposed by the minister administering the Crown Land Management Act 2016. The use and development of the land described in this PoM must:

- Be consistent with the purpose for which the land was dedicated or reserved
- Consider native title rights and interests and be consistent with the provisions of the Commonwealth Native Title Act 1993
- Consider the inchoate interests of Aboriginal people where an undetermined Aboriginal Land Claim exists
- Consider and not be in conflict with any interests and rights granted under the Crown Land Management Act 2016
- Consider any interests held on title.

Legislative requirements

The Sydney Local Environmental Plan 2012 ("LEP") specifies the range of uses and activities that may be permitted on the land, in accordance with the relevant zoning and associated objectives. Several uses are also set out in the Local Government (General) Regulation 2021 ("Regulation").

Guidelines and core objectives of the community land category

Under the LG Act, uses and the development of community land must be consistent with the guidelines for categorisation, the core objectives of each category, and any other additional objectives that Council proposes to place on the community land categories.

Consistency with Council adopted policies and strategies

Relevant Council policies and strategies as at the date of adoption of this PoM are identified in the Appendices and have been used to guide the outcomes of this PoM.

Council's adopted policies and strategies will continue to develop after the preparation of this PoM. Management of Council assets, and their development will consider existing policies and strategic frameworks at the relevant time.

Indigenous Cultural and Intellectual Protocols

Activities that involve the representation or depiction of Aboriginal and Torres Strait Islander peoples heritage or living culture must adhere to Indigenous Cultural and Intellectual Protocols.

Community Engagement

Community engagement is guided by the City of Sydney's Community Engagement Strategy.

To ensure that that matters impacting Crown and community land continue to reflect community values, priorities and interests, the City of Sydney will undertake engagement activities that are:

- Clear in scope and purpose
- Promote dialogue and open up a genuine discussion
- Influence outcomes and decisions
- Are inclusive and accessible

In addition, engagement with Aboriginal and Torres Strait Islander communities must be guided by the City's Aboriginal and Torres Strait Islander Protocols and respect cultural practices and Indigenous cultural and intellectual property rights.

In line with this Plan of Management, the Native Title Act 1993 and Crown Land Management Act 2016, the City of Sydney will always notify Traditional Custodians and Cultural Knowledge Holders on decisions about Crown land that may impact Native Title.

Buildings and structures

Express authorisation

This PoM expressly authorises the development of new buildings, structures and civil infrastructure, and the redevelopment / refurbishment of buildings, structures and civil infrastructure which support the desired use of Prince Alfred Park.

Such buildings, structures and civil infrastructure will not materially harm the use of the land for any of the purposes in which it was dedicated or reserved and will be consistent with the:

- Core objectives of the categories that apply to the land
- Crown reserve purpose
- LEP and any other applicable Environmental Planning Instruments
- Applicable master plans, asset management plans and any subsequent detailed design plans.

Consistent with the objectives of this PoM, development activities must also include sustainable initiatives and measures, where feasible.

Native Title and Public Works

Where it is proposed to construct or establish a public work on reserved or dedicated Crown land, where Native Title is not extinguished, prior to approval, the City of Sydney will ensure that Native Title Manager advice is sought to ensure that the works can be validated under the Native Title Act 1993 and the appropriate native title holders, claimants or NTSCorp will be

provided the appropriate procedural rights as required under the Native Title Act 1993.

Assessment and approval of permissible uses and development activities

The authorisation in a PoM gives 'in principle' support for uses and development activities consistent with the objectives for land categorisation to proceed to development assessment under the Environmental Planning and Assessment Act 1979 ("EP&A Act").

This PoM does not in itself imply or grant consent for uses or development activities. Any proposed uses and development activities which are consistent with this PoM must still be referred for development consent and where required, be advertised widely for information and invitation to comment. Any subsequent application for development consent would be supported by and assessed against this PoM.

Prohibited activities

Activities and uses that are inconsistent with the reserve purpose or core objectives associated with the applicable community land category are prohibited.

Certain activities at Prince Alfred Park may also be prohibited by the applicable land use zoning. The City of Sydney may prohibit certain activities from time to time. Prohibited uses will be communicated via City bookings, lease and licence agreements, or otherwise communicated where prohibited activities may be temporary.

Managing impacts on adjoining land uses

Uses and activities permitted at Prince Alfred Park must consider the needs of and impacts on residents, workers and adjoining land uses in terms of accessibility, noise, lighting, traffic and parking.

Scale and intensity of use

The scale and intensity of development and activities on Crown and community land is to be generally compatible with the scale and anticipated use of the park, reserve and associated facility.

In particular, the scale and intensity of use will be consistent with the carrying capacity of the land, and any master plan or development consent relating to the land.

Organised sports use

This PoM specifically authorises activities at Prince Alfred Park which may attract high numbers of people including organised sport activities and training, school sport competitions, commercial activities and one-off community events and performances.

The allocation of Prince Alfred Park for organised sport and school sport will comply with City of Sydney's seasonal allocations process. Applications for permissible activities will be assessed on a case-by- case basis by Outdoor Venue Management.

The scale and intensity of such activities will be managed by City's booking process and associated conditions of use.

High Intensity use

This PoM specifically authorises activities at Prince Alfred Park which may attract high numbers of people including one-off community events and performances.

Applications for permissible activities will be assessed on a case-by- case basis by Outdoor Venue Management.

The scale and intensity of such activities will be managed by the City of Sydney's booking process and associated conditions of use.

Informal use

The intensity of use for informal recreational activities across Prince Alfred Park and settings (such as playgrounds, fitness stations and park seating) will be determined by the community use of the site but will be managed to avoid undue impacts on park fabric and environment.

Commercial uses

Commercial operations for cafes, markets and kiosks that support and encourage community use of the open space, and/or address a community need are to be assessed based on the proposed scale and intensity of use and are authorised subject to compatibility with the objectives identified within this PoM.

Funding

Funding is integral to implementing the management targets identified with this PoM and is defined under two categories:

- Capital works involving the construction and development of new facilities and structures
- Maintenance and management of the park.

The implementation of this PoM is achieved through its linkage with Council's management plan, operational budget, and capital works program.

Council currently funds management and maintenance costs through its annual budget allocation and uses capital funds and 7.11 contributions for capital and nonrecurrent works.

Funding arrangements for the park need to address recurrent costs of management and maintenance, together with capital costs for new facilities or upgrading works. Funding for construction of new facilities is generally through the annual budgeting process, but special projects may be partly funded through New South Wales Government grant allocations, which may involve matching funding from Council.

Sources of funding include but are not limited to:

- 7.11 contributions utilised for new landscaping and/or facilities complementary to the core management objectives.
- Partnerships there is an opportunity to develop further partnerships with residents and interested people in relation to park improvements and ongoing management, such as bush regeneration.
- Park revenue income from the park is generated by lease and licence fees, and from applicants for approved functions and events.

 Grants – several state and federal government grants are available to assist with capital works in the park.

What are leases and licences

Leases and licences formalise the use of Crown and community land by groups such as sporting clubs, community groups and schools, or by commercial organisations and individuals providing facilities or services for public use. The occupation of Crown and community land not only applies to the surface of the land but also includes the airspace above and subsurface below.

A lease is normally issued where exclusive control of all or part of an area by a user is proposed. Licences allow multiple and non-exclusive use of an area. A licence may be required where intermittent or short-term use or control of all or part of the park, or associated facilities are proposed. Several licences for different users can apply to the same area at the same time, provided there is no conflict of interest.

The City's ability to lease or licence Crown reserves managed as community land such as Prince Alfred Park is authorised by section 3.22 of the CLM Act, which requires the preparation of a community land PoM, adopted by Council, to authorise an occupancy or use agreement.

What are short-term uses

Agreements for the use of Crown and community land may be granted for short-term activities such as access, filming and events. These casual arrangements allow for non-exclusive use of any associated land and/or facility that may range in duration from a few hours to 12 months. The short-term uses permissible within this PoM are detailed within **Section 10**.

Other Estates

Easements across Crown and community land for the purpose of public utilities, providing pipes, conduits, or other connections under the surface of the ground, for the connection of premises

adjoining the community land to a facility on the community land shall be authorised by this PoM, and shall be subject to the following criteria:

- There is no feasible alternative to connecting to a facility on the community land
- There is no significant impact on the land
- Where the proposal involves the creation of an easement and/or a restriction on the future development potential of the property, compensation is assessed.

In instances where there is an encroachment (existing or proposed) upon public land by a permanent structure, and the structure does not significantly interfere with the functioning of the Crown reserve, the City of Sydney may consider the creation of an easement. In all cases, the applicant is to be responsible for all costs incurred by City of Sydney in the creation of the easement.

Subject to the provisions of Section 47F of the LG Act, an estate in respect of this land category is expressly authorised by this PoM for the purpose of a "public road" where the provision of that road is consistent with the core objectives stated herein and where the road is necessary for the enjoyment of that land.

Authorisation of tenure

Tenure may be granted for exclusive and nonexclusive uses to any organisation for any compatible purpose, as determined by Council, on such terms as Council may provide.

Under section 46 of the LG Act, a lease or licence may only be granted for a maximum term of 21 years, including options. A lease or licence for a term exceeding 5 years may be granted only by tender unless it is granted to a non-profit organisation. All leases and licences must be publicly notified for a minimum period of 28 days.

Agreements for a short-term, casual purpose may be issued in accordance with section 46 of the LG Act where that purpose is prescribed by the Regulations.

To ensure that usage or occupation of the reserve is appropriate for the proposed tenure, a council Crown land manager must always consider:

- Compatibility with the Crown reserve purpose and core objectives for the category of the land
- Compatibility with the applicable land zoning
- If development consent is required and has been obtained (and other consents under the EP&A Act and LG Act)
- Environmental and social impacts of the activities to be permitted by the proposed tenure
- Appropriate term (period of occupation)
- Capability of the Crown reserve to support the proposed tenure
- Current and future use of the land
- If the issue of the proposed tenure will materially harm the use of the land for any of the purposes for which it was dedicated or reserved.

In addition to the conditions provided within the authorisations, the granting of tenure must also:

- Have no negative impact on historical heritage sites or significant fabric
- Not alienate the park or reserve unreasonably
- Be ecologically sustainable
- Have a component of community benefit
- Demonstrate a clear nexus between the activity and the park or Crown reserve
- Not result in overuse of the area or conflict with community use of the area
- Ensure traffic, parking and essential or required vehicular access implications are considered
- Be in accordance with all Council policies and procedures governing the use of open space.

A use agreement (lease, licence, short-term use or other estate) on Crown land may impact Native Title rights and interests. A use agreement issued on Crown land must be issued in accordance with future act provisions of the Native Title Act 1993, and in accordance with Part 8 of the CLM Act unless Native Title is extinguished. For Crown land, which is not excluded land, this will require written advice from Council's Native Title Manager that it

complies with any applicable provisions of the Native Title legislation.

Where the land is subject to a claim under the Aboriginal Land Rights Act 1983 the issue of any lease, licence or other estate will not prevent the land from being transferred in the event the claim is granted.

Express authorisation of Tenure under this Plan of Management

Sections 10-12 detail the specific authorisations and purposes for which tenure may be granted in accordance with the community land categories for Prince Alfred Park. The purposes for which tenure may be granted are consistent with existing uses and will enable the social, intellectual, spiritual and physical enrichment of residents, workers, and visitors to the City of Sydney area.

The following outlines general authorisations applicable under this PoM and an indication of the criteria in which specific activities are to be assessed by the City of Sydney.

Access

Access for building-related activities including for construction or maintenance purposes

Access across community land shall be authorised under this PoM provided that (but not limited to):

- The access is of a temporary nature
- In circumstances where proposed works require access and it is associated with an adjoining property, proponents must clearly demonstrate that there are no alternative means of access available to avoid access through community land to undertake the required development works
- A performance bond as prescribed in Council's Schedule of Fees and Charges in respect of potential damage to City assets is lodged with the City of Sydney
- All necessary approvals have been obtained

 The City of Sydney is in receipt of proof of suitable insurances including public liability insurance.

Temporary structures

Land use planning controls

Under the LEP, the temporary use of community land may be deemed as exempt development if the proposed activity can be authorised under the LG Act and is no more than 52 days in any 12-month period ("the prescribed period").

Temporary structures for building-related activities including for construction or maintenance purposes

The City of Sydney may authorise a short-term licence for the placement of temporary building-related structures provided that (but not limited to):

- The use of community land is within the prescribed period
- In circumstances where the proposed works are associated with an adjoining property, proponents must clearly demonstrate that there are no alternative means of placement available to avoid use of community land to undertake the required development or maintenance works including satisfying any safety requirements under the Work, Health and Safety Act 2011
- Building-related structures comply with the City of Sydney's technical requirements
- A performance bond as prescribed in Council's Schedule of Fees and Charges in respect of potential damage to City assets is lodged with the City of Sydney
- All necessary approvals have been obtained
- The City of Sydney is in receipt of proof of suitable insurances including public liability insurance.

Proponents can refer to the following City of Sydney documents as a technical guide for temporary structures until such time as they are revised and adopted:

- Guidelines for Hoardings and Scaffolding 2017
- Draft Code of Practice for Hoisting and Construction Activities in Public Places.

If the City of Sydney is unable to approve shortterm licence for these activities, applicants should consider an application under the provisions of the Access to Neighbouring Lands Act 2000.

Temporary structures related to events

The use of community land for the placement of temporary event structures shall be authorised under this PoM provided (but not limited to):

- The use of community land is within the prescribed period
- The event structures comply with the City of Sydney's technical specifications and where required, relevant standards identified within the State Environmental Planning Policy (Exempt and Complying Development Codes) 2008
- A performance bond as prescribed in Council's Schedule of Fees and Charges in respect of potential damage to City assets is lodged with the City of Sydney
- All necessary approvals have been obtained
- The City of Sydney is in receipt of proof of suitable insurances including public liability insurance.

Bookings and events

Temporary events

Temporary events and activities are to be assessed and approved in accordance with the City of Sydney's temporary event approvals process and in line with existing applicable guidelines, policies and legislative requirements, both locally and at a State Government level.

The following criteria is not an exhaustive list but provides guidance on how temporary events and activities are assessed:

- Location including permissible use and compatibility with the relevant land
- Scale and intensity
- Duration and date sensitivity
- Proposed operational times
- Required infrastructure and proposed production design

- Access and logistics requirements
- Environmental impacts
- Proposed signage and/or advertising
- Addressing safety and security requirements.

Venues for hire

The City of Sydney offers a diverse range of indoor and outdoor venues for hire on a short-term or hourly basis that service the community enabling cultural, recreational and social outcomes.

Applications to use venues for hire are to be assessed and approved in accordance with City's venue for hire approval process and in line with existing applicable guidelines, policies and legislative requirements.

All applicable fees are outlined in Council's adopted schedule of fees and charges.

Banner Hire

The City of Sydney banner network is used to promote events and activities which are of public interest. Banner campaigns are subject to approval and must comply with the City's Banner Terms and Conditions. All applicable fees are outlined in Council's adopted schedule of fees and charges.

Personal trainers

The City of Sydney encourages all members of its community to use parks and open space responsibly in meeting their health, well-being and fitness needs.

The City of Sydney chooses not to charge for the use of its parks and open spaces for outdoor fitness training as it does not wish to create a barrier to participating in physical exercise.

Personal fitness trainers including commercial, not-for-profit and community groups, wishing to train outdoors in Council's local government area are expected to comply with the Outdoor Fitness Training Voluntary Code of Conduct and its criteria for use.

Fitness training groups and activities that are exempt from this Code are:

- Walking groups
- Activities of schools under the supervision or a teacher

 Hirers that have a current booking with the City to use a sports field, oval or court and comply with the City of Sydney's Terms and Conditions of Use.

9. Management targets and strategies

The table below outlines the management targets or desired outcomes for Prince Alfred Park, including the means and strategies for their realisation, and means of assessment and review by the City of Sydney.

Ref	ef Values / Roles Management Target Means (strategies for implementation)		Performance Measures	
		1.0 IDENTITY CHARACTER	AND EXPERIENCING THE PLACE	
1.1	A meaning of the place that resonates with Country	To implement a meaning and description that reflects connection to place	Work with the community to establish a meaning and description that captures the place's connection to Country	Consultation completed Adopted meaning and description
1.2	A place which signposts and celebrates local, natural and cultural history	To contribute to the spaces identity and character	Investigate the inclusion of informative and interpretive elements that reflect the spaces historical identity and natural character	Increased visibility of park identity
1.3	A centrally located regional park	 To conserve the park for the use and enjoyment of future generations 	Protect and conserve the overall park open space as a legacy for future communities	Maintain records of public comments in relation to park. Regular review of register to guide future directions
1.4	A green oasis in a highly urbanised area	 To conserve the "green" and natural character of the park 	Management has regard for conserving green and natural character of the park	Increased use of park measured by survey and observation
				_
		2.0 ACCESS, CONNEC	CTIONS AND ACCESSIBILITY	
2.1	A well-connected space to adjoining neighbourhoods and to district and regional users	 To provide functional, inviting, accessible and safe routes to the park from adjoining areas 	Review, monitor and work towards improving local access routes for workplace precincts and adjoining residential areas	Maintain records of public comments in relation to park access. Regular review of register to guide future directions
2.2	Wayfinding that seamlessly aids access and use	 To provide effective wayfinding and signage for park users and cyclists 	Maintain and upgrade wayfinding and signage in accordance with asset management plan Where required, implement new wayfinding and signage	Increased local use of park, measured by observation Routine surveys, audits and inspections
2.3	A place that is clear, easy and safe to move around	To provide functional, attractive and compliant internal circulation routes and path networks	Maintain and upgrade paths and pavements in accordance with park service levels Where required, implement new pathways to create greater connectivity in park	Path and pavements managed in accordance with Australian Standards Routine surveys, audits and inspections
2.4	An appropriately lit environment	 To provide adequate lighting to support desired night access, recreational and leisurely use of open space 	Maintain and renew lighting in accordance with asset management plan Monitor to identify lighting issues and address as require	Lighting maintained in accordance with Australian Standards Routine surveys, audits and inspections

Ref	Values / Roles	Management Target	Means	Performance Measures
			(strategies for implementation)	
2.5	A community destination accessible from the cycle network	To enable park to be effectively accessed from cycle network and encourage cycle use	Monitor and manage use of cycleways and shared pedestrian pathways Where required, integrate enhancement of cycle facilities into park improvements	Increased local use of park by cyclists, measured by surveys and observation Maintain records of public comments in relation to cycleways. Regularly review of register to guide future directions
2.6	A place that is not compromised by parking and vehicle access	 To provide a balanced approach to parking To provide and manage functional maintenance and emergency access mitigating adverse impacts on park and uses Prevent unauthorised vehicle access 	Manage existing off-street parking to ensure efficiency and equity Ensure that permitted use of vehicles in park are regulated and do not affect community use of space Ongoing surveillance and enforcement of open space areas Incorporate educational activities into ongoing management	
	-	3.0 COMMUNITY	USE AND ACTIVATION	_
3.1	A place of respite for users and adjacent residents	To ensure that the park provides a range of flexible and informal use spaces that are attractive and comfortable to be in	Ensure that park planning, and management maintains and enhances flexible informal use of spaces for broad community benefit	Increased local use of park measured by survey and observation
3.2	Play spaces that support children and family use of park	To provide access to quality play environments that aid early childhood development and provide engaging play settings	Ongoing provision of play experiences complementary to park character and capacity	Increased local use of play spaces measured by survey and observation
3.3	Spaces and facilities that support youth use of the park	To sustainably respond to youth needs for gathering and activity spaces	Investigate opportunities to create greater activation of park for youth gathering and activity	Community feedback Maintain records of public comments in relation to youth activities. Regularly review of register to guide future directions
3.4	A place for daily fitness	To support and manage a sustainable level of fitness activity in the park	Support the role of the park for fitness activities in accordance with Council's policy framework Monitor to identify management issues and address as required	Maintain records of public comments in relation to fitness activities. Regularly review of register to guide future directions
3.5	A place for dog walking and exercise	To provide for effective dog exercise in accordance with Companion Animals Act	Manage off leash dog access to spaces as defined by City's Companion Animals Policy Monitor to identify management issues and address as required	Dog access maintained Reports of conflicts between dogs and other park users
3.6	A place that recognises and celebrates First Nations living culture	To celebrate First Nations heritage and living culture	For the pursuit of 'practising living culture', work with the First Nations community to understand the processes and procedures required to enhance access to spaces and facilities	Review existing policies and procedures
3.7	A place for events	To sustainably encourage temporary event use that contributes to local activation and cultural and community outcomes	To facilitate temporary event use that is appropriate to scale of spaces and in consideration of other park uses Manage events in accordance with event's guidelines for Prince Alfred Park	Increased use of park for events appropriate to scale and intensity Ongoing review and compliance of guidelines

Ref	Values / Roles	Management Target	Means	Performance Measures
3.8	A place that is open and usable by all members of community	That the park is managed as part of a coordinated compassionate approach across the city to assisting homeless persons	(strategies for implementation) Ongoing management of people sleeping rough in the park in accordance with the City of Sydney's policy on homelessness in public spaces, which 'recognises the right of everyone in the community to use public spaces' (Homelessness Action Plan 2019) and aims to ensure that public space can be accessed and enjoyed by everyone, including people who are homeless	Maintain records of public feedback in relation to people sleeping rough. Regular review of register to guide future directions
3.9	A safe place to visit day and night	To ensure the park and park facilities provide a safe place	Monitor ongoing safety and access in park and facilities	Percentage of people who feel safe in these spaces
	aty and light	to visit and pass through, appropriate to intended (and varied) usage times of facilities and access routes	Coordinate with local police to identify and act on safety issues Where improvements are proposed, ensure that they are designed and maintained in accordance with Crime Prevention through Environmental Design principles	Safe spaces with no reported incidents Sustained relationship with local police
3.10	A place that provides access to public amenities	 Maintain access and provision of public toilet facilities for all park users 	Monitor to identify management issues for public toilet facilities, address as required	Maintain records of public comments in relation to public toilets. Regularly review of register to guide future directions
Prince Alfred Park Pool				
3.11	Important aquatic facilities for the city centre and its southern fringe	To maintain and enhance the value and role of the Aquatic Centre for the residential and workforce community	Maintain and enhance the role of Prince Alfred Park Pool Regularly monitor for improvements to centre services and operations	Usage and visitation of aquatic centre, measured by bookings Centre user satisfaction surveys
Coronation Recreation Centre and Tennis Courts				
3.12	A place of mixed active and passive recreation roles for the community	To provide multi-purpose indoor and outdoor spaces that cater for community needs	Maintain and enhance the role of Coronation Recreation Centre Regularly monitor for improvements to centre services and operations	Increased use measured by surveys, observation and bookings
3.13	Tennis courts that provide an active heart to the park	To maintain and enhance the role of the tennis courts for the residential, school and workforce community	Maintain and enhance role of tennis courts Regularly monitor for improvements and refinements to services	Increased use measured by surveys, observation and bookings
3.14	Outdoor courts that facilitate recreation and fitness	To maintain and enhance role of outdoor courts in providing fitness and leisure for workforce and residents	Enhance role of courts for a diverse range of uses Monitor to identify management issues and address as required	Increased use measured by surveys and observation
Inner	Sydney High School			
3.15	Multi-use of south- eastern park as school activity / break out space during day	To facilitate sustainable use of part of the park as a break out and activity area for school students limiting impacts on generally community use and access	Finalise and implement licence agreement. Monitor to identify management issues and address as required	Finalised licence Sustained relationship with Department Education

Ref	Values / Roles	Management Target	Means (strategies for implementation)	Performance Measures
		4.0 FACILITIES AND	BUILT INFRASTRUCTURE	
Park	elements			
4.1	Park elements that support park use and create an attractive character	To support recreational and leisure use of park while avoiding proliferation of elements	Maintain and renew park furniture and other park elements in accordance with asset management plan Monitor the appropriateness of placement Implement new improvements, where required	Measured against contract KPIs Routine surveys, audits and inspections
Infras	structure			
4.2	Underground infrastructure	To ensure services infrastructure requirements are effectively integrated into planning and design	Liaise and coordinate with services authorities to identify amplification and renewal works that may impact spaces Manage to limit impacts on use and facilitate effective make good / integration	Sustained relationship with authorities
		5.0 ENVIRONMEN	T AND SUSTAINABILITY	
Vege	tation management a	nd urban ecology		
5.1	Resilient landscaping to future-proof our greenspaces	To sustain a green landscape for continued community enjoyment	Maintain and renew horticulture, grass cover and plantings in accordance with park service levels and City guidelines	Improved grass cover condition Measurement and monitoring of vegetation Compliance with park service levels
5.2	Landscaping and planting that interprets the original natural environment	 To increase indigenous plantings within the park landscape 	Where appropriate and site conditions allow, investigate the planting of indigenous species	Increased indigenous plantings
5.3	A place of diverse habitats	 To increase habitat value of natural and built features To protect and improve existing habitat areas 	Investigate the potential to enhance habitat values through areas of built form and natural ground Maintain and manage areas of bush restoration in accordance with Bush Restoration Service Levels Monitor sites for species and conservation values	Monitoring of habitat values Compliance with bush restoration service levels
5.4		To enhance ecological importance in open space	Maintain urban ecology advisory role for proposed works associated with open space Where appropriate, explore opportunities to: Engage with the Aboriginal community to celebrate, promote and educate on ecological knowledge and principles Increase community understanding and participation in the preservation of greenspace and ecological elements	Ongoing internal participation in open space works Consultation completed Increased public participation in community greening initiatives
5.5	Places that are connected to support biodiversity	Increase biodiverse connectivity within the site and surrounds	Increase habitat value for key sites and species, as identified in the biodiversity corridor Implement in accordance with Landscape Code and Park Service Levels	Monitoring of habitat values Compliance with Landscape Code and Park Service Levels

Ref	Values / Roles	Management Target	Means (strategies for implementation)	Performance Measures		
Shade	Shade and temperature management					
5.6	A place that is cool, calm and comfortable in summer heat	To conserve existing shade tree canopy and to selectively extend to create new shade	Maintain and manage existing tree canopy for ongoing health Plan for and integrate tree canopy shade in suitable locations across site	Preserved and increased shade cover Increased use of park measured by observation		
5.7	Established plantings which contribute to the park setting and habitat	 To effectively maintain and manage the existing tree resources at optimum health for their safe and practical lifespans To effectively plan for succession planting 	Implement tree management including pruning and/or removal of trees and replacement planting in accordance with park service levels and City guidelines Plan and implement a succession planting program in accordance with tree management plan	Improved tree health and successful establishment of new trees as measured by arborist's survey Compliance with park service levels and City guidelines Implemented succession planting and tree management plan		
Water	r management					
5.8	A place exhibiting water sensitive urban design	To effectively manage water use and runoff	Where feasible, implement water saving initiatives, alternative water sources and install metering to effectively manage water use Implement water-sensitive urban design to minimise environmental degradation and improve waterway quality	Increased savings in water consumption Reduced potable water demand for park Improved water quality		
Fnero	gy management		materinary quanty			
5.9	A place exhibiting sustainable energy management	To effectively manage energy use	Where feasible, implement energy management initiatives, renewable energy, investigate alternatives to temporary generators and install metering as appropriate to effectively manage energy	Sustainable initiatives implemented Increased savings in energy consumption Reduction in open space maintenance post event activities		
Was	te management					
5.10	A place exhibiting sustainable waste management practices	 A place that maximises the diversion of waste away from landfill 	Ongoing implementation and support of best practice waste management activities	Minimised waste measured against contract KPI's and audits		
		6.0 CULTUI	RE AND HERITAGE			
6.1	A place that represent Aboriginal people and their living culture	To identify and interpret Aboriginal cultural heritage values of the local area	Consult with Aboriginal people on how to interpret and integrate cultural heritage values in ongoing planning of improvements	Consultation completed Implementation of processes		
6.2	A place which is a conservatory of natural and cultural heritage	 To appropriately manage and conserve elements of heritage significance To guide management and design decision making to achieve optimum heritage management outcomes 	Preparation and ongoing implementation of supporting documentation to guide the maintenance of sensitive and significant heritage assets or fabric	Completed supporting documentation		
6.3	A place that connects the community to the city's past and present	To enable park users to understand the rich and complex layering of natural and cultural values represented on the site and add to the experience and use of the park	Develop a cohesive framework that recognises Strategies 6.1-6.2	Adoption of supporting framework		

Ref	Values / Roles	Management Target	Means (strategies for implementation)	Performance Measures
6.4	A place that provides a canvas for arts and culture	To facilitate public art in temporary and permanent forms that complements the park setting and adds to the range of experiences provided	Consider opportunities to implement temporary and permanent art installations, where appropriate	Increased representation of public art in park
		7.0 MANAGEMEN	IT AND MAINTENANCE	
7.1	Potential future integration with Central Precinct Renewal Program	To optimise the benefits of the Central Station precinct redevelopment for Belmore Park and the community	Monitor and participate in ongoing planning for the Central Station precinct	Sustained relationship with TfNSW and State Government regarding Central Precinct Renewal Program
7.2	A place which is clean, well- maintained and carefully managed	To provide well-maintained parklands	Maintenance programs carried out in accordance with City of Sydney Parks Maintenance Technical Specifications	Regular visitation and condition assessments Measured against contract KPI's and audits
7.3	Facilities that continue to service and meet the community's needs	To provide well-maintained facilities	Maintain and renew facilities in accordance with asset management plans	Regular visitation and condition assessments Measured against contract KPI's and audits
7.4	Appropriate leases and licences	To ensure that tenure and permitted use arrangements allow the widest possible community access to open space and are orientated to mutually compatible recreational, sporting, community, educational, cultural and social activities	All future leases and licences to meet the requirements of the Local Government Act 1993, Crown Land Management Act 2016 and Native Title Act 1993	Ongoing review and compliance of leases and licences

10. Park category authorisations

Table 5. Permissible uses and development activities – Park Category

Table 5 outlines the permitted uses and development activities of the areas of Prince Alfred Park categorised as Park subject to City of Sydney assessment, approvals and booking/hire systems.

This is not an exhaustive list and other non-listed uses and development activities may still be permitted subject to merit and compatibility with the Crown reserve purpose, core objectives and aims of this Plan of Management.

Uses

Access through a Crown reserve (e.g. to undertake building activities associated with adjoining property)

- Advertising consistent with Crown reserve purpose (e.g. banners and signage)
- Broadcasts associated with any event, concert or public speech
- Café/Kiosk, including outdoor seating and tables
- Casual and informal recreation
- Catering and coffee carts
- Community, cultural, educational and social uses
- Concerts and other performances, including both live performances and film (cinema and TV)
- Conducting a commercial photography session or filming (as defined in the Local Government Act 1993)
- Decorations, displays, exhibitions, fairs, fashion parades, festivals and shows
- Emergency occupation for prevention, preparedness, response and recovery
- Engaging in an appropriate trade or business (e.g. community auctions and similar activities)

Development Activities

- Advertising structures and signage (e.g. banners and signage) that:
 - o relate to approved uses/activities
 - are discrete and temporary
 - o complies with Planning requirements
 - o are approved by the City of Sydney
- Café/Kiosk, including outdoor seating and tables
- Development that facilitates community, cultural, educational, recreational and social activities, including but not limited to:
 - Adaptive reuse of existing building/structures for a use compatible with the park
 - Amenities to facilitate the safety, use and enjoyment of the park (e.g. seating, shade structures, BBQ, picnic tables, toilets, bike rings)
 - Ancillary areas to facilitate use and enjoyment by the community (e.g. storage and change rooms, car parks)
 - Buildings and structures that facilitate the permissible uses and activities (e.g. grandstands, pavilions, fitness equipment, playgrounds, outdoor courts)
 - o Community greening
 - Improving access including active transport, disability access to facilities, amenity and the visual character of the general community area (e.g. fountains, pathways, lighting, paved areas, hard and soft landscaped areas)

Uses

Development Activities

- Functions (e.g. commemorative services, book launches, film releases, balls, and similar activities)
- Markets
- Outreach services
- Passive and active recreational activities
- Playgroups
- Playing a musical instrument, or singing for fee or reward
- Public art or other cultural installations
- Public speeches, meetings, workshops, seminars and presentations, including educational programs
- Publicly accessible ancillary areas (e.g. toilets)
- Recreational and sporting activities consistent with an outdoor recreational facility, for example but not limited to:
 - Marked courts (basketball, volleyball, badminton and netball)
- Signage (cultural, educational, regulatory and wayfinding)
- Social events (e.g. weddings, picnics and community gatherings)
- Sports, fitness and leisure training or classes
- Storage (e.g. ancillary to use of park)
- Temporary structures (e.g. building/construction or events related)
- Venue hire

- Development that facilitates energy and water efficiencies (e.g. solar lighting and photovoltaic panels, stormwater harvesting and storage, swales, rain gardens, irrigation and reticulation systems)
- Environmental management (e.g. remediation and flood mitigation work)
- Heritage and cultural interpretation (e.g. memorials and public art)
- Markets
- Signage (cultural, educational, regulatory and wayfinding)
- Temporary structures (e.g. building/construction or events related)

Table 6. Express authorisation of tenure – Park Category

The Local Government Act 1993 requires that any lease, licence, short-term use or other estate over community land must be expressly authorised by a Plan of Management. **Table 6** outlines purposes for which tenure may be granted on community land categorised as Park. Licences and approvals for short-term casual use or occupation for a range of uses may also be granted for Prince Alfred Park in accordance with Clause 116 of the Local Government (General) Regulation 2021.

Any lease, licence or short-term proposal will be individually assessed and considered, including the community benefit, compatibility with this Plan of Management and the capacity of the area to support the activity. The below is not an exhaustive list and other non-listed purposes may still be permitted subject to merit.

Type of tenure arrangement	Purpose for which tenure may be granted
Lease (up to 21 years)	Sympathetic, compatible uses may include:
	 Café/kiosk areas, including seating and tables
Licence (up to 21 years)	 Access through a Crown reserve (e.g. to undertake building activities associated with adjoining property)
	 Café/Kiosk, including outdoor seating and tables
	- Coffee carts
	 Community, cultural, educational and social uses
	 Emergency occupation for prevention, preparedness, response and recovery
	-
	 Management and operation of outdoor court facilities
	 Markets
	 Break out and activity area for school students Outreach services
	 Storage hire (e.g. ancillary to use of park)
Short-term agreement (12 months or less)	 Access through a Crown reserve (e.g. to undertake building activities associated with adjoining property)
	 Advertising consistent with Crown reserve purpose (e.g. banners and signage)
	 Broadcasts associated with any event, concert or public speech
	 Casual and informal recreation
	 Catering and coffee carts
	 Community, cultural, educational and social uses
	 Concerts and other performances, including both live performances and film (cinema and TV)
	 Conducting a commercial photography session or filming (as defined in the Local Government Act 1993)
	 Decorations, displays, exhibitions, fairs, fashion parades, festivals and shows
	 Emergency occupation for prevention, preparedness, response and recovery
	 Engaging in an appropriate trade or business (e.g. community auctions and similar activities)
	 Functions (e.g. commemorative services, book launches, film releases, balls, and similar activities)
	- Kiosks
	- Markets
	 Outreach services
	 Playgroups
	 Playing a musical instrument, or singing for fee or reward
	 Public art installations

Type of tenure arrangement	Purpose for which tenure may be granted
	 Public speeches, meetings, workshops, seminars and presentations, including educational programs
	Signage
	 Social events (e.g. weddings, picnics and community gatherings)
	 Sports, fitness and leisure training or classes
	 Storage hire (e.g. ancillary to use of park)
	 Temporary structures (e.g. building/construction or events related)
	Venue hire
Other estates	This Plan of Management allows City of Sydney to grant 'an estate' over community land for the provision of public utilities and works associated with or ancillary to public utilities in accordance with the Local Government Act 1993.
	Estates may also be granted across community land for the provision of pipes, conduits, or other connections under the surface of the ground for the connection of premises adjoining the community land to a facility of the council or other public utility provider that is situated on community land.
	Note: refer Section 8 for Express authorisation of tenure under this Plan of Management.

11. Sportsground category - authorisations

Table 7. Permissible uses and development activities – Sportsground Category

Table 7 outlines the permitted uses and development activities of the areas of Prince Alfred Park categorised as Sportsground subject to City of Sydney assessment, approvals and booking/hire systems.

This is not an exhaustive list and other non-listed uses and development activities may still be permitted subject to merit and compatibility with the Crown reserve purpose, core objectives and aims of this Plan of Management.

Uses

- Access through a Crown reserve (e.g. to undertake building activities associated with adjoining property)
- Active recreational and sporting activities consistent with a recreational area or outdoor facility, for example but not limited to:
 - Marked courts (basketball, volleyball, badminton, tennis and netball)
- Advertising consistent with Crown reserve purpose (e.g. banners and signage)
- Ancillary ceremonies (e.g. rehearsal of opening and closing ceremonies, cheer squads)
- Broadcasting of sporting fixtures
- Casual or informal recreation
- Community, cultural, educational and social uses (e.g. events, gatherings and public meetings)
- Conducting a commercial photography session or filming (as defined in the Local Government Act 1993)
- Emergency occupation for prevention, preparedness, response and recovery
- Management and operation of recreational facilities

Development Activities

- Advertising structures and signage (e.g. banners and signage) that:
 - o relate to approved uses/activities
 - are discrete and temporary
 - o complies with Planning requirements
 - o are approved by the City of Sydney
- Amenities to facilitate the safety, use and enjoyment of the recreational area or outdoor facility (e.g. seating, shelters, shade structures, drinking fountains)
- Development for the purposes of conducting and facilitating organised sport (both amateur and professional)
- Development for the purposes of improving access including disability access and facilities, amenity and the visual character of the recreational area or outdoor facility (e.g. landscaping, lighting, paved areas, hard and soft landscaped areas)
- Development of outdoor recreational facilities that support the permissible uses and activities (e.g. sports fields, skateparks, courts, goal posts, sight screens and fencing)
- Development that facilitates energy and water efficiencies (e.g. solar lighting and photovoltaic

U	Uses		evelopment Activities
-	Organised and unstructured sporting activities (including fixtures and events)		panels, water storage vessels, irrigation and water reticulation systems)
_	Seating embankment for spectators along edge of playing field	-	Environmental management (e.g. remediation and flood mitigation work)
-	Shade structures, storage ancillary to recreational uses, community events or	-	Promotion of organised and unstructured recreation activities
	gatherings, and public meetings	-	Signage (cultural, educational, regulatory and
_	Shelters, seating and drinking fountains associated with path around perimeter of playing fields	_	wayfinding) Temporary structures (e.g. building/construction or events related)
_	Signage (cultural, educational, regulatory and wayfinding)		
_	Sports, fitness and leisure training or classes		
-	Temporary structures (e.g. building/construction or events related)		
-	Uses reasonably associated with the promotion or enhancement of sporting groups, fixtures and events (e.g. "guest" events for juniors, gala days, club meetings)		

Table 8. Express authorisation of tenure – Sportsground Category

Venue hire

The Local Government Act 1993 requires that any lease, licence, short-term use or other estate over community land must be expressly authorised by a Plan of Management. **Table 8** outlines purposes for which tenure may be granted on community land categorised as Sportsground. Licences and approvals for short-term casual use or occupation for a range of uses may also be granted for Prince Alfred Park in accordance with Clause 116 of the Local Government (General) Regulation 2021.

Any lease, licence or short-term proposal will be individually assessed and considered, including the community benefit, compatibility with this Plan of Managementand the capacity of the area to support the activity. The below is not an exhaustive list and other non-listed purposes may still be permitted subject to merit.

Type of tenure arrangement	Purpose for which tenure may be granted
Licence (up to 21	Sympathetic, compatible uses may include:
years)	 Access through a Crown reserve (e.g. to undertake building activities associated with adjoining property)
	 Emergency occupation for prevention, preparedness, response and recovery
	 Management and operation of recreational area or outdoor facility
Short-term agreement (12 months or less)	 Access through a Crown reserve (e.g. to undertake building activities associated with adjoining property)
	 Active recreational and sporting activities
	 Advertising consistent with Crown reserve purpose (e.g. banners and signage)
	 Ancillary ceremonies (e.g. rehearsal of opening and closing ceremonies, cheer squads, etc.)
	 Broadcasting or filming of sporting fixtures
	 Casual or informal recreation
	 Community, cultural, educational and social uses (e.g. events, gatherings and public meetings)
	 Conducting a commercial photography session or filming (as defined in the Local Government Act 1993)
	 Emergency occupation for prevention, preparedness, response and recovery
	 Organised and unstructured sporting activities (including fixtures and events)
	 Seasonal, one-off, and irregular sporting competitions and training
	- Signage
	 Sports, fitness and leisure training or classes
	 Temporary structures (e.g. building/construction or events related)
	 Uses reasonably associated with the promotion or enhancement of sporting groups, fixtures and events (e.g. "guest" events for juniors, gala days, club meetings)
	Venue hire
Other estates	This Plan of Management allows City of Sydney to grant 'an estate' over community land for the provision of public utilities and works associated with or ancillary to public utilities in accordance with the Local Government Act 1993.
	Estates may also be granted across community land for the provision of pipes, conduits, or other connections under the surface of the ground for the connection of premises adjoining the community land to a facility of the council or other public utility provider that is situated on community land.
	Note: refer Section 8 for Express authorisation of tenure under this Plan of Management.

12. General Community Use category authorisations

Table 9. Permissible uses and development activities – General Community Use Category

Table 9 outlines the permitted uses and development activities of the areas of Prince Alfred Park categorised as General Community Use subject to City of Sydney assessment, approvals and booking/hire systems.

This is not an exhaustive list and other non-listed uses and development activities may still be permitted subject to merit and compatibility with the Crown reserve purpose, core objectives and aims of this Plan of Management.

Uses

- Access through a Crown reserve (e.g. to undertake building activities associated with adjoining property)
- Active and passive recreational and sporting activities consistent with the nature of the relevant indoor recreational facilities, for example but not limited to:
 - Aquatic facility (learn to swim classes, squad training, fitness and health classes including aqua aerobics, recreational and competitive swimming and diving, organised water sports including water polo, diving, hydrotherapy facilities)
 - Recreational facility (junior sports programs, sporting competitions, learn-toplay classes, multipurpose court hire – basketball, netball, futsal, volleyball and badminton, sporting event hire, table tennis, wheelchair basketball, pickleball, rollerskating, unicycling, training)
- Advertising consistent with Crown reserve purpose (e.g. banners and signage)
- Broadcasts associated with any event, concert, or public speech
- Café/Kiosk, including outdoor seating and tables

Development Activities

- Advertising structures and signage (e.g. banners and signage) that:
 - o relate to approved uses/activities
 - o are discrete and temporary
 - o complies with Planning requirements
 - o are approved by the City of Sydney
- Café/Kiosk, including outdoor seating and tables
- Development that facilitates community, cultural, educational, recreational and social activities, including but not limited to:
 - Amenities that facilitate the safety, use and enjoyment of the facility (e.g. kitchens and toilets)
 - Buildings and structures that facilitate the permissible uses and activities
 - Improving access including disability access to facilities, amenity and the visual character of the general community area (e.g. fountains, pathways, lighting, paved areas, hard and soft landscaped areas)
 - Provision of ancillary areas to facilitate use and enjoyment by the community (e.g. storage, waste rooms and change rooms/showers)

Uses

- Catering and coffee carts
- Centre-based education and care (e.g. long day care, pre-school, occasional care and outside school hours care)
- Commercial uses ancillary to community and indoor recreational facilities (e.g. sale or hire of recreational equipment, sports tuition, healthrelated services)
- Community, cultural, educational and social uses
- Concerts and other performances, including both live performances and film (cinema and TV)
- Conducting a commercial photography session and filming (as defined in the Local Government Act 1993)
- Decorations, displays, exhibitions, fairs, fashion parades, festivals and shows
- Emergency occupation for prevention, preparedness, response and recovery
- Engaging in an appropriate trade or business (e.g. community auctions and similar activities)
- Functions (e.g. commemorative services, book launches, film releases, balls, and similar activities)
- Management and operation of community and recreational facilities
- Markets
- Outreach services
- Playgroups
- Playing a musical instrument, or singing for fee or reward
- Public art or other cultural installations
- Public speeches, meetings, workshops, seminars and presentations, including educational programs
- Signage (cultural, educational, regulatory and wayfinding)
- Social events (e.g. weddings and community gatherings)
- Storage hire (e.g. ancillary to use of community or recreational facility)
- Temporary structures (e.g. building/construction or events related)
- Venue for hire

Development Activities

- Development that facilitates energy and water efficiencies (e.g. solar lighting and photovoltaic panels, stormwater harvesting and storage, irrigation and reticulation systems)
- Environmental management (e.g. remediation and flood mitigation work)
- Heritage and cultural interpretation (e.g. memorials and public art)
- Markets
- Signage (cultural, educational, regulatory and wavfinding)
- Temporary structures (e.g. building/construction or events related)

Table 10. Express authorisation of tenure – General Community Use Category

The Local Government Act 1993 requires that any lease, licence, short-term use or other estate over community land must be expressly authorised by a Plan of Management. **Table 10** outlines purposes for which tenure may be granted on community land categorised as General Community Use. Licences and approvals for short-term casual use or occupation for a range of uses may also be granted for Prince Alfred Park in accordance with Clause 116 of the Local Government (General) Regulation 2021.

Any lease, licence or short-term proposal will be individually assessed and considered, including the community benefit, compatibility with this Plan of Management and the capacity of the area to support the activity. The below is not an exhaustive list and other non-listed purposes may still be permitted subject to merit.

Type of tenure arrangement	Purpose for which tenure may be granted
Lease (up to 21 years)	Sympathetic, compatible uses may include but are not limited to:
	 Café/Kiosk, including outdoor seating and tables
	 Centre-based education and care
	 Commercial activities ancillary to community, cultural and recreational use (e.g. hire or sale of recreational equipment, physiotherapist, dietician, social enterprise)
	 Community purposes (e.g. community meetings)
	 Cultural purposes (e.g. dramatic productions and galleries)
	 Educational purposes (e.g. libraries, information centre)
	 Health or Social Support services (e.g. medical practitioner)
	 Recreational purposes (e.g. fitness and dance classes)
	 Management and operation of community or recreational facility
Licence (up to 21 years)	 Access through a Crown reserve (e.g. to undertake building activities associated with adjoining property)
	 Café/Kiosk, including outdoor seating and tables
	 Centre-based education and care
	 Commercial activities ancillary to community, cultural and recreational use (e.g. hire or sale of recreational equipment, physiotherapist, dietician, social enterprise)
	 Community purposes (e.g. community meetings)
	 Cultural purposes (e.g. concerts, dramatic productions and galleries)
	 Educational purposes (e.g. libraries, education classes, workshops)
	 Emergency occupation for prevention, preparedness, response and recovery
	 Health or Social Support services (e.g. medical practitioner)
	 Management and operation of community of recreational facility
	- Markets
	 Outreach services

Type of tenure arrangement	Pu	Purpose for which tenure may be granted	
	_	Recreational purposes (e.g. fitness and dance classes, games)	
	_	Storage hire (e.g. ancillary to community or recreational use)	
Short-term agreement (12 months or less)	-	Access through a Crown reserve (e.g. to undertake building activities associated with adjoining property)	
	_	Active and passive recreational activities	
	_	Advertising consistent with Crown reserve purpose (e.g. banners and signage)	
	_	Broadcasts associated with any event, concert, or public speech	
	_	Catering and coffee carts	
	_	Community, cultural, educational and social uses	
	-	Concerts and other performances, including both live performances and film (cinema and TV)	
	_	Conducting a commercial photography session and filming (as defined in the Local Government Act 1993)	
	_	Decorations, displays, exhibitions, fairs, fashion parades, festivals and shows	
	_	Emergency occupation for prevention, preparedness, response and recovery	
	_	Engaging in an appropriate trade or business (e.g. community auctions and similar activities)	
	_	Functions (e.g. commemorative services, book launches, film releases, balls, and similar activities)	
	_	Kiosks	
	_	Markets	
	_	Organised and unstructured sporting activities (including fixtures and events)	
	_	Outreach services	
	_	Playgroups	
	_	Playing a musical instrument, or singing for fee or reward	
	_	Public art or other cultural installations	
	_	Public speeches, meetings, workshops, seminars and presentations, including educational programs	
	_	Seasonal, one-off, and irregular sporting competitions and training	
	_	Signage	
	_	Social events (e.g. weddings and community gatherings)	
	_	Sports, fitness and leisure training or classes	
	_	Storage hire (e.g. ancillary to use of community or recreational facility)	
	_	Temporary structures (e.g. building/construction or events related)	
	_	Venue hire	

Type of tenure arrangement	Purpose for which tenure may be granted
Other estates	This Plan of Management allows City of Sydney to grant 'an estate' over community land for the provision of public utilities and works associated with or ancillary to public utilities in accordance with the Local Government Act 1993.
	Estates may also be granted across community land for the provision of pipes, conduits, or other connections under the surface of the ground for the connection of premises adjoining the community land to a facility of the council or other public utility provider that is situated on community land.
	Note: refer Section 8 for Express authorisation of tenure under this Plan of Management.

13. Appendices

Glossary of terms

Term	Definition
Categorisation	This informs the category for the specified land under the Local Government Act 1993
	Confined to Park, Sportsground and General Community Use
Community Greening	Community participation in activities, initiatives and programs that promote education and awareness on greening and the environment.
Community Land	Classification of land under the Local Government Act 1993 requiring a Plan of Management
Council Crown Land Manager	City of Sydney's appointed position under the Crown Land Management Act 2016
Crown Land	Land owned by the State of New South Wales
Crown Reserve	Crown land that has been dedicated or reserved in accordance with legislation
Outreach Services	Voluntary and Professional Services - a service, group or program that provides food and material support, social contact, clinical outreach, and critical care to people who are homeless as well as other disadvantaged groups. Mobile voluntary services are not provided from a building or other fixed place but are provided from vehicles or general 'pop up' infrastructure within an outdoor public space
Temporary Structure	 Is not designed, installed or constructed to be permanent; and Is erected on public land to facilitate demolition, excavation, construction, or maintenance work; and site safety/security fencing, scaffolding, cantilevered work platforms and other constructed-related temporary structures; or Is erected on public land to facilitate events activities and involves the installation of stages, platforms, tents, marquees, booths, and other events-related temporary structures.
Tenure	The authorisation upon which land or buildings are occupied, e.g. lease, licence, short-term agreement or easement.

References

- Prince Alfred Park Plan of Management 1993
- Prince Alfred Park Plan of Management and Master Plan 2005
- Open Space, Sports and Recreation Needs Study 2016
- Crown Reserves Plan of Management Engagement Report February 2021

Refer also to policies and strategies review in this Appendix.

City of Sydney Policy framework

The City of Sydney has developed an extensive range of policies which provide guidance to decision-making. A number of these influence planning and management decision making for open space.

In some cases, these documents should always guide reserve planning and management having regard for the reserve purpose and core objectives of the community land category.

A summary of the key policies and their relationship to open space planning and management are as follows:

Purpose Key principles Implications for the plan of management

A City for All- youth action plan 2017-2027

Articulates the outcomes that the City wants to achieve for young people, as well as a vision for ensuring that Sydney continues and strengthens its status as a youth-friendly city.

This plan applies the framework of social sustainability, which puts people at the heart of cities and recognises that personal wellbeing impacts on, and is impacted by, the collective wellbeing of the community.

- Inclusive: young people have opportunities to succeed
- Connected: young people feel connected and welcomed in their community
- Liveable: young people live safe and healthy lives
- Engaged: young people have a voice and can influence change

Planning and management of open space must recognise youth as a key existing and potential user of open space facilitating opportunities for youth gather and interact and to undertake activities relevant to a diverse demographic.

Asset Management Policy 2016

To ensure that the City has information knowledge and understanding about the long-term and the cumulative consequences of being the custodian of public infrastructure.

This is achieved by ensuring that the systems and processes are in place to enable people to determine the most effective and efficient options for delivering infrastructure related services while controlling exposure to risk and loss

- Take a lifecycle approach and apply a whole of life
- 2. Sustainable environmental performance
- Best value balance financial, environmental and social aspects to achieve best value
- 4. Long-term financial plans s
- 5. up to date infrastructure asset information to inform decisions
- Sharing of asset data through digital platforms
- 7. Service levels infrastructure asset service levels will be clearly defined
- 8. Manage risks associated with infrastructure assets; and
- 9. Continuous improvement of asset management practices

Implementation of park improvements must use the City's established materials and treatments systems where applicable. Maintenance must be systematic and pro-active to optimise the safe useful lifespan of parks materials finishes and elements.

Community Gardens Policy 2016

Outlines a framework for community gardeners to grow fresh organic produce to supplement their groceries and to develop friendships, socialise with neighbours and to connect with residents in their local community

Community gardens connect with vibrant local communities and economies to create a space for people to meet and share knowledge, learn new skills and harvest in a harmonious way. These activities encourage interaction between diverse people in passive recreation and gardening pursuits

- Promote community gardens as demonstration sites where people can meet, work together, build stronger community relationships and learn about sustainability;
- Document and standardise processes, procedures and criteria;
- Help increase the number of community gardens according to the City's capacity; community need and availability of appropriate sites;
- Clarify the rights and responsibilities of all stakeholders involved;
- Support community gardens to become self-managed and encourage community ownership;
- Recommend the development of new community gardens on land established for community use as part of proposed park upgrades and developments.
- Ensure that there is potential for a community garden within a kilometre (a 15 minute walk) of the dwellings of most city residents;
- Promote access for the community to fresh, organic and locally produced herbs, vegetables and fruit;
- Ensure gardens are well maintained by the garden members to demonstrate a high standard to the community

Consideration and implementation of community gardens must be done in accordance with the Community Gardens Policy 2016 in particular the principles and site selection criteria. Creation of a community garden to a specific site must also have regard for conservation of the specific park values and the core objectives of the applicable community land category.

Inclusive and accessible public domain policy 2019

Outlines the City's vision is for an inclusive and accessible public domain which:

- provides equity of access in the public domain for people with disability,
- provides people with disability with more equitable opportunities to participate in employment and social and cultural life in the City of Sydney,
- enables people with disability to visit, travel through, explore and enjoy the City's outdoor spaces with independence and dignity, and
- enables people with disability to make informed decisions about their journey in the public domain.

When planning parks and playgrounds, the City adopts a network approach to ensure that within a network of parks within each neighbourhood, a variety of experiences and amenities are provided.

- All City parks, including pocket parks and playgrounds will be designed to include a continuous accessible path of travel to key elements in the park, and ensure that permanent furniture is accessible and inclusive of people with a range of disabilities. Inclusive play elements and play spaces will be strategically located across the City's networks of parks and play spaces.
- The design of the City's neighbourhood and iconic parks will consider the inclusion of socially supportive amenities, such as accessible public toilets and on site mobility parking spaces where feasible, taking into account existing amenities nearby

Planning design and management of reserves shall implement the vision and principles of the Inclusive and accessible public domain policy 2019, and relevant standards and design codes.

Markets Policy 2019

Establishes the City of Sydney's approach to approval of markets and the level of commitment it requires from market operators to achieve quality market operations. It aims to facilitate well managed markets that help to support and contribute to local communities, complementing the offerings of local businesses

The City will:

- apply a consistent assessment framework to the approval of Market Site Applications and Market Proposals
- require Market Operators to demonstrate capacity to meet community needs, contribute to social cohesion, strengthen the local economy, and complement the offerings of local businesses
- consult the community about new Market Proposals by providing consultation opportunities for the community to comment.

Planning design and management of reserves shall implement the principles of the community gardens policy 2019, having regard for conservation of the specific park values and the core objectives of the applicable community land category.

Mobile Voluntary Services Policy 2020

Recognises and values the contribution made by mobile voluntary services within the inner city in supporting people experiencing homelessness, food insecurity and disadvantage.

The City will work with mobile voluntary services to facilitate the delivery of effective and responsible services that meet the needs and rights of service users, while using public places in a responsible and respectful manner

The Policy seeks to guide the City's role in assisting disadvantaged persons in:

- ensuring equitable access to public places;
- balancing the needs of all users of public places including mobile voluntary services, people experiencing homelessness, pedestrians, local residents and businesses;
- providing public places that are clean, safe with high level amenity;
- encouraging responsible behaviour by all people in our public places, whilst acting to ensure that disadvantaged people are not discriminated against and are treated with compassion and respect;
- investigating and respond to community feedback and complaints about the improper use of public places, and;
- considering appropriate action using the City's regulatory powers and the City's Compliance Policy to ensure that public places are safe and accessible to all users

Planning design and management of reserves shall implement the principles of the mobile voluntary services policy 2019, having regard for conservation of the specific park values and the core objectives of the applicable community land category.

Busking & Aboriginal & Torres Street Islander Policy 2019

Outlines the criteria for exemptions for cultural practitioners as well as the criteria for giving or receiving an approval to busk, the conditions of the approval and regulations that apply to busking in the City of Sydney

Key Principles:

- Sydney has a strong tradition of busking and buskers contribute to a sense of place and the character of the city
- Buskers make an important contribution to the cultural life of the city and help build a social city
- Buskers contribute to the tourist experience of Sydney and drive foottraffic

Planning design and management of reserves shall consider the potential for busking specific to each site, and its related carrying capacity, management of impacts on other park values, uses, and neighbours, and the core objectives of the applicable community land category.

Purpose	Key principles	Implications for the plan of management
	 Busking is a legitimate means for professional artists and performers to make income. 	
	 Busking is a legitimate means for hobbyists, amateur performers, enthusiasts or anyone to express themselves creatively in the public domain. 	
	 Busking is an important part of the ecology of the creative industries. 	
	 The practice of Aboriginal and Torres Strait Islander Cultural Heritage is a unique and important activity that takes place in the public domain. 	
	 Regulation of busking activity should expect nothing more or less of buskers than any other person or group of people using shared public space. 	
	 Other users of public space, residents, business owners and workers in the city have a right to quietly enjoy the city's open spaces. 	

Outdoor Dining Policy 2016

To set out the circumstances and conditions under which Council will issue approvals for outdoor dining on the public footway and other similar public domain areas

To promote public access and well managed outdoor dining on footways and in parks, Council will consider the following (summary of items relevant to open space):

- promote accessibility on the footway by maintaining a consistent and predictable clear path of travel for all users;
- manage neighbourhood amenity through minimising additional noise, visual, and other impacts;
- consider the appropriateness of applications for approval against Council's adopted guidelines;

Planning design and management of reserves shall consider the potential for outdoor dining specific to each site, and its related carrying capacity, management of impacts on other park values, uses, and neighbours, and the core objectives of the applicable community land category.

Public Art Policy 2016

To reflect the City's commitment to the development of a tolerant, diverse, prosperous and sustainable city which values its rich natural, cultural and urban heritage As the most visible and accessible art form, public art plays a role of unprecedented importance in contributing to the poetic dimension of the city. Thriving art and culture are the great indicators of a city's pulse and should have a palpable presence throughout the city. Guiding Principles include:

- Align significant City Art projects with major Sustainable Sydney 2030 urban design projects
- 2. Recognise and celebrate Aboriginal stories and heritage in public spaces
- Aboriginal artists will foster awareness in the local community of a history and histories of the local land and its original peoples.
- Support local artists and activate city places through temporary art projects
- Support vibrant places in Village Centres with community art and City Art projects

Planning design and management of reserves shall consider the potential for public art specific to each site including both temporary and permanent installations.

Temporary installations may be preferred generally as these provide a greater level of flexibility and capacity to adapt and evolve the character of spaces.

This shall include consideration of the reserves carrying capacity, management of impacts on other park values, uses, and neighbours, and the core

Purpose	Key principles	Implications for the plan of management
	 Promote high quality public art in private development Support stakeholder and government partners to facilitate public art opportunities Manage and maintain the City's collection of permanent art works, monuments and memorials Initiate and implement programs to communicate, educate and engage the public about City Art 	objectives of the applicable community land category.
	Intended public art outcomes applicable to Crown Reserves include:	
	 The integration of art into the fabric of the city in ways that will reflect, respond and give meaning to Sydney's unique environment, history and culturally diverse society. 	
	 A commitment to excellence, innovation and diversity in keeping with the aesthetic and cultural significance of the city's public domain and with the dynamic and experimental nature of contemporary art practice. 	
	 Nurturing the city as a creative environment in which opportunities for artists and their role in the community can flourish and expand. 	
	 Encouragement of a greater contribution by artists to the design and development of the public domain by implementing collaborations between artists, architects, landscape architects, urban designers and planners in relevant Council capital works projects. 	
	 Involvement of Sydney's diverse communities in the creative planning process to encourage civic pride and developing the distinct local character of the city's villages. 	
	 Increased understanding and enjoyment of public art and an awareness and appreciation of the significant benefits provided by a rich and diverse artistic environment. 	
	 Providing a sustainable framework for the care and conservation of the City's unique cultural heritage. 	
	 Support/direct any temporary public art projects in accordance with the Public Art Strategy. 	

Tree Management Policy 2013

The purpose of this policy is to:

- establish the City of Sydney's commitment and future strategic direction for tree planting, protection, management and maintenance of its urban forest
- address tree management and maintenance issues faced by the City of Sydney
- provide a framework for decision making, documentation and standardised processes to ensure consistency in the management of the City of Sydney's urban forest

The objectives of the Tree Management Policy are to:

- prioritise the maintenance and protection of the existing tree population
- broaden the emphasis of urban tree management to include urban forestry principles, with trees managed as a collective asset, to maximise the benefits canopy cover provides
- improve the quality and quantity of City of Sydney's canopy cover
- increase species diversity and improve the age spread of the urban forest
- recognise and protect trees considered significant due to heritage, cultural, social and ecological criteria
- increase awareness and educate the community, developers and Council staff on the value of trees in the urban landscape
- enhance the City of Sydney's reputation within the community as a steward and manager of trees.

Planning design and management of reserves shall recognise the key priority of effective tree management, however where conflicts arise (e.g. poor tree health) decision making is to be guided by the policy.

Management shall also consider impacts on other park values, uses, and neighbours, and the core objectives of the applicable community land category in considering actions.

Naming Policy 2018

This policy provides clear direction for the naming of suburbs, roads, parks, open spaces, places and buildings that are owned, operated or managed by the City of Sydney

- Names must be meaningful, clear and concise, and can reflect the location and purpose.
- Names must have local or cultural relevance, reflecting the heritage and history of local people, events, the community or landscape. Names should not refer to or reflect current commercial businesses in that location.
- 3. Dual naming to restore traditional Gadigal names to geographical features is strongly supported. Aboriginal names are encouraged and shall be in the local Gadigal language, chosen in consultation with the Metropolitan Local Aboriginal Land Council and the City's Aboriginal and Torres Strait Islander Advisory Panel.
- Names acknowledging the multicultural nature of our society and gender diversity are encouraged.
- Place names assigned by the Geographical Names Board and road names should not be changed, except where necessary to avoid ambiguity or duplication. These names become part of the historical fabric of a community and should be respected as such.

Management of reserves shall consider the potential for dual naming to reflect Gadigal connections, and to contribute to First nations recognition and acknowledgment.

Purpose	Key principles	Implications for the plan of management
	6. Names that perpetuate the names of eminent persons, such as historical figures, prominent local residents of community identities, may be considered. These names will normally only be applied posthumously, however there may be occasions when a name is suggested which honours a living person. Such a person's contribution to the local community should have been of outstanding benefit to the community. Ownership of the land if not sufficient reason for the application of the owner's name to a geographical feature.	n S
	The name of a person still holding public office will not be used.	
	 Long and clumsily constructed names and names composed of tw or more words (for placenames) or more than three words (for roads) should be avoided except where culturally appropriate. 	0
	Repetition of commonly used name will be avoided.	s
	 Duplication of road names within th local government area, and within a 10 kilometre radius must be avoide 	l
	11. Names for different parts of the same feature, such as a park or building, will be avoided whenever possible and the one name applied throughout its entire space unless there are very clearly defined boundaries between one space and another or distinct features warranting a separate name.	ı
	12. Where names have been changed or corrupted by long established local usage, it is not usually advisable to attempt to restore the original form; that spelling which is sanctioned by general usage should be adopted.	d
	 Names considered offensive or like to give offence should not be used. 	ly
	14. Names must conform to the principles in the Place Naming Policy and the NSW Addressing User Manual endorsed by the Geographical Names Board, particularly in relation to language, grammar and duplication.	
	The community will be consulted or all naming proposals through public exhibition	

City of Sydney Strategy framework

The City of Sydney has also developed a range of strategies focused on specific issues and open space considerations relevant to open space planning and management. While strategies are high-level guideline documents and usually carry less influence than policies, they can provide important references for planning and management decision making for open space.

Purpose	Key principles	Implications for the plan of management
		Of management

A City for All - Inclusion (Disability) Action Plan 2017-2021

This plan includes a series of actions designed to actively address barriers faced by people with disability in all age groups. They build on the success of previous plans, and harness new and emerging opportunities

This *Inclusion (Disability) Action Plan* will set the framework and priorities for:

- meeting the City's responsibilities under the NSW Disability Inclusion Act 2014, the (Cth) Disability Discrimination Act 1992 and the NSW Carers (Recognition) Act 2010
- identifying barriers to inclusion, and developing strategies and actions that will respond to and address those barriers
- continuous improvement in relation to inclusion and access for people with disability
- achieving outcomes for people with disability and/or caring responsibilities in line with the City of Sydney's Social Sustainability Policy - A City for All and forthcoming action plan.

Four key directions

The action plan focuses on four key directions:

- the development of positive community attitudes and behaviours towards people with disability and carers
- the creation of more liveable communities for people with disability and carers
- the achievement of a higher rate of meaningful employment participation by people with disability and carers through inclusive employment practices
- more equitable access to mainstream services for people with disability through better systems and processes.

Planning design and management of reserves shall implement the relevant directions of the strategy and ensure design and implementation is undertaken in accordance with relevant standards and design codes.

This shall include reference to the Inclusive and accessible public domain Policy 2019.

Adapting for Climate Change - A long term strategy for the City of Sydney 2019

This strategy sets out the impacts the changing climate will have on our city, the risks these pose and the actions the City of Sydney, businesses and communities must take now, and in the decades to come. This is the City's first adaptation strategy and has been written to raise the issues and opportunities that adapting to climate change will present. As our understanding of the risks and responses develops over time, so the adaptation strategy will evolve in the years to come. This will ensure that the City of Sydney continues to be a resilient and globally competitive place to work and live.

In 2070 in Sydney, the changing climate will likely mean:

- An increase in average temperatures
- An increase in extreme heat days
- An increase in air particulates and pollution
- An increase in rainfall intensity and storm events – Continued variability in annual rainfall
- An increase in bushfire conditions
- An increase in drought conditions
- An increase in sea levels and the extent of coastal inundation

The plan describes five principles for management actions:

- Resilient and long-term: politically sustainable, economically efficient and socially inclusive
- Flexible and dynamic: able to evolve and respond to unexpected trends and consequences
- 3. Based on the most up-to-date data
- 4. Able to harness natural environmental systems
- 5. Delivered via a comprehensive and effective communication strategy.

Planning design and management of reserves shall apply the principles of the strategy and will monitor the ongoing development of climate science as applicable to open space management.

Management shall also consider impacts on other park values, uses, and neighbours, and the core objectives of the applicable community land category in considering actions.

Wayfinding Strategy Report 2012

A Wayfinding System that allows the delivery of a more legible public domain that encourages people to walk with comfort and confidence around the City of Sydney.

The strategy provides a guiding document to inform future design and is supported by separate style guides and element manuals.

For residents, visitors and commuters a coherent wayfinding system throughout the Sydney LGA is paramount. The system requires two conventions – i.e. naming and placement policies; and visual information such as maps and signs.

The principal requirements are:

- Enabling pedestrians to assess and plan (to "understand") their journeys and find their way about at street level with ease and confidence:
- To help build up and reinforce an effective and reliable cognitive map of Sydney for pedestrians;
- To create a common and constantly updated central information system flexible enough to be applied in all relevant forms and media, such as maps, signs and websites;
- Provide the information overlay to the Liveable Green Network across the City of Sydney local government area.

Planning design and management of reserves shall apply the principles of the strategy, and any implementation will be guided by the strategy and supported documentation.

Management shall also consider impacts on other park values, uses, and neighbours, and the core objectives of the applicable community land category in considering actions.

Asset Management Plan 2020

Asset management is the combination of management, financial, economic, and engineering and other practices applied to physical assets with the objective of providing the required level of service in the most cost effective manner."

It is a "whole of life" approach that includes planning, acquisition, operation, maintenance and disposal of assets.

This report assessed the City's current resources and evaluated the efficacy of current asset management.

The policy objectives are:

- Provide infrastructure and services to sustain the City of Sydney communities
- Implement a life-cycle approach to the management of infrastructure and public assets
- Ensure that service delivery needs are the primary driver for infrastructure asset management practices
- Provide a sustainable funding model that provides assets aligned with the City's long-term plans and community needs
- Develop and implement best value environmentally sustainable asset management practices
- Provide reliable asset and infrastructure data through supported digital platforms

The plan identifies considerations for management of Parks and open spaces and Trees. The Plan then assesses current performance against identified service levels Planning design and management of reserves shall apply the principles and systems of the strategy and the associated maintenance service levels as defined by the City.

Management shall also consider impacts on other park values, uses, and neighbours, and the core objectives of the applicable community land category in considering actions.

City Centre Public Art Plan 2013

The City Centre Public Art Plan aims to bring inspiring public art with a permanent legacy to Sydney's residents and visitors

Guiding Principles

- Transforming Sydney with a legacy of permanent public art works
- Supporting events and temporary works of art
- Allowing quality, diversity, inclusivity and fairness
- Working with our history, our stories and our existing public art
- Considering children
- Looking to the future, remaining flexible and being open to change
- Ensuring amenity and sustainability
- Creating partnerships

Opportunities

- Use our distance as a chance to be original
- Involve artists for successful outcomes
- Use art to make the city more legible and easier to navigate
- Try a variety of art types and approaches
- Share initiatives with government agencies, arts groups, and other
- countries and leading cities
- Develop local public-private initiatives
- Consider other opportunities

Planning design and management of reserves shall consider the potential for public art specific to each site including both temporary and permanent installations. This shall include reference to the Public Art Policy 2016.

Management shall also consider impacts on other park values, uses, and neighbours, and the core objectives of the applicable community land category in considering actions.

Purpose	Key principles	Implications for the plan of management
City North Public Domain F	Plan 2015	
The Plan outlines ideas for improving City streets and open spaces which can be used as guidelines for future development. It forms part of the overall City Centre Public Domain Plan	 Guiding directions include: Strengthen north-south streets and encourage east-west pedestrian permeability Reinforce a connected public space at Circular Quay and create a unified square from the building edge to the water Reinforce Martin Place as the City's premier civic and public space Create a linked series of park and garden spaces and upgrade existing open spaces 	Planning design and management of reserves in the plan area shall apply the identified principles and strategies (note these have been included where applicable in management targets and Strategies in the PoM. Management shall also consider impacts on other park values, uses, and neighbours, and the core objectives of the applicable community land category in considering actions.

City Plan LSPS 2036

Since 2008, the City of Sydney has been working towards a vision of a green, global and connected city. Sustainable.

Sydney 2030 captures this vision and the ambitious environmental, economic, social and cultural goals arising.

The plan reinforces 10 villages, reflecting the historic growth of Sydney. Each has its own character and contributes to the wide diversity of housing, jobs, services and recreation available to residents. The village areas typically have a centre or high street which provides services, fresh food, entertainment options and infrastructure for the community within a 5 to 10-minute walk for most people.

Support and encourage active building edges and high-quality activation of the

The plan identifies the following planning priorities

Infrastructure

public domain

- Movement for walkable neighbourhoods and a connected city
- Align development and growth with supporting infrastructure
- Supporting community wellbeing with social infrastructure

Liveability

- A creative and socially connected city
- Creating great places
- New homes for a diverse community
- Productivity
- Growing a stronger, more competitive Central Sydney
- Developing innovative and diverse business clusters in City Fringe
- Protecting industrial and urban services in the Southern Enterprise Area and evolving businesses in the Green Square-Mascot Strategic Centre

Sustainability

 Protecting and enhancing the natural environment for a resilient city Planning design and management of reserves shall apply the identified principles and

strategies of the LSPS.

Management shall also consider impacts on other park values, uses, and neighbours, and the core objectives of the applicable community land category in considering actions.

Purpose	Key principles	Implications for the plan of management
	 Creating better buildings and places to reduce emissions and waste and use water efficiently 	
	 Increasing resilience of people and infrastructure against natural and urban hazards 	
	Governance and implementation	
	 Open, accountable and collaborative planning 	

Climate Emergency Response 2020

The City of Sydney Council declared a climate emergency in June 2019, stating that climate change poses a serious risk to the people of Sydney.

The plan sets science-based targets that guided its work to reduce carbon emissions and make operations more resilient to climate-related hazards

Generally, the City seeks to take bold steps to reduce the city's environmental footprint and promoting transformative change in energy production, resource consumption, water use and climate adaptation in a way that is inclusive and supports a just transition across all communities.

Principles

- City actions are at a pace and magnitude commensurate with science-based climate observations and models to limit global heating to less than 1.5°C above pre industrial levels
- Actions are inclusive and acknowledge the First Peoples of Australia and the need for a just transition
- All City functions, activities and decisionmaking will address the climate emergency
- The City can influence others through its networks, functions and activities
- Staff across the organisation are champions of change
- Pro-active, timely communication and reporting are essential to influence and mobilise action
- An empowered community will take positive climate actions and be more resilient to future challenges

Goals

- Address climate emergency priorities in our major strategies, projects and service delivery
- 2. Decarbonise the City's procurement of products, services and assets
- 3. Empower staff to act more sustainably and become more resilient
- Streamline governance processes to support significant climate action
- 5. Use the planning system to support climate emergency priorities
- Develop, prioritise and embed communications about the climate emergency
- Support the community to take further action to address the climate emergency
- Help the community access onsite and offsite renewables, including
- 9. 100 per cent GreenPower

Planning design and management of reserves shall apply the identified principles and goals for the climate action plan.

Management shall also consider impacts on other park values, uses, and neighbours, and the core objectives of the applicable community land category in considering actions.

Purpose	Key principles	Implications for the plan of management
	 10. Substantially increase the number of existing buildings that achieve net zero energy use and switch to recycled water within 10 years 11. Share resources and work collaboratively with other councils 12. Collaborate with allies to drive change to state and federal policies and regulations to transition to a zero carbon economy, and ensure sustainable waste and water policies 	

Community Safety Action Plan 2019-2023

Sets out the City of Sydney's contribution to making Sydney a safe and resilient place to live, visit, work and study. It describes the commitment to safety and our areas of focus for the next five years.

Priority areas are as listed

Safe streets and spaces

- Increase actual and perceived public safety in city streets and spaces and ensure they are well lit and attractive
- Promote a creative and vibrant night life to reduce alcohol related anti-social behaviour
- Improve road, public transport and pedestrian safety

Crime prevention and response

- Reduce the opportunities for crime to occur
- Contribute to reducing domestic and family violence and sexual assault
- Contribute to preventing child abuse and supporting effective responses

Ready and resilient

- Ensure Sydney knows how to prevent, prepare for, respond
- to and recover from emergencies
- Build resilient and connected communities to increase safety
- Reduce harm from drugs and alcohol

A safe global destination

- Ensure visitors feel safe and welcome in Sydney
- Promote Sydney's Safety Globally
- Help international students to live, study and work safely in Sydney

Planning design and management of reserves shall apply the identified priority areas of the Community safety Action Plan.

Management shall also consider impacts on other park values, uses, and neighbours, and the core objectives of the applicable community land category in considering actions.

Cultural Policy-and-Action-Plan 2014-2024

Plan for how the City of Sydney can unlock the creative potential of its city and its creative community

Vision

- Creativity in Sydney is visible
- Innovation is central to Sydney's creative community
- Sydney takes pride in its Aboriginal history, culture and its contemporary expression
- Cultural experiences and creative opportunities are valued and accessible
- Sydney's diversity is prized and promoted

Planning design and management of reserves shall apply the vision, strategic priorities, and founding principles of the Action Plan.

Management shall also consider impacts on other park values, uses, and neighbours, and the core objectives of the applicable community land category in considering actions.

Purpose	Key principles	Implications for the plan of management
	 Sydney welcomes bold ideas, new visions and unexpected connections 	
	 Curiosity is encouraged and opportunities for discovery are everywhere 	
	Strategic Priorities	
	 Precinct distinctiveness and creativity in the public domain 	
	 New avenues for creative participation 	
	 Sector sustainability: surviving and thriving 	
	 Improving access, creating markets 	
	 Sharing knowledge 	
	 Global engagement 	
	Foundation principles	
	 Culture and creativity are central to all our lives and to our community's sense of identity and confidence. 	
	 Creativity is part of the human condition, and its expression defines and reflects our culture and our community. 	
	 Culture reflects, reinforces, and shapes our identity: individual identity, identification with a community and our connections to place. 	
	 Aboriginal culture, now globally recognised as the world's oldest continuous living culture, is our city's most unique and enduring asset. 	
	 Sydney's citizens and visitors have the right of access and contribute to the city's cultural and creative life and its history and heritage. 	
	 Sydney's cultural riches arise from a plethora of diverse activity at all scales, arising from the 200 nationalities that make up our city, and the many diverse communities that form bonds around identity, interests, and place. 	
	 Cultural and creative activity contribute to many community concerns and priorities including economic, social, behavioural and environmental objectives through catalysing civic participation, promoting stewardship of place, preserving cultural heritage, exploring the challenges of climate change and supporting economic development. 	
	 Initiative, experimentation and enterprise is the bedrock of fermenting a creative culture. Creative risk is a pre-condition of innovation and industry growth. 	
Cycling Strategy and Action		

Cycling Strategy and Action Plan 2018-2030

Priorities

- Connecting the network
 Supporting people to ride
 Supporting businesses

Planning design and management of reserves shall apply the actions of the Cycle

Purpose	Key principles	Implications for the plan of management
Recognises a 2030 target for 10 per cent of all trips in the city to be	Leadership and advocacy	Plan in particular with regard to Connecting the Network.
made by bike.		Management shall also consider impacts on other park values, uses, and neighbours, and the core objectives of the applicable community land category in considering actions.

Decentralised Water Master Plan 2012-2030

The master plan proposes to utilise local water resources in a way that represents a radical departure from current practice. The proposed decentralised water system can provide immediate and significant reductions in mains water consumption by using recycled water to cool and green the City contributing towards climate change adaptation

Priorities

- Reducing 10 per cent of mains water demand within the City of Sydney LGA by 2030
- Reducing 25 per cent of mains water demand within the City of Sydney's own buildings and operations by 2030
- Replacing 30 per cent of mains water demand within the City of Sydney LGA with recycled water for non-drinking uses by 2030
- Reducing 50 per cent of sediments and suspended solids and 15 per cent of nutrients currently discharged into the waterways from stormwater run-off generated within the City of Sydney LGA by 2030.

Planning design and management of reserves shall apply the priorities of the Master Plan.

Management shall also consider impacts on other park values, uses, and neighbours, and the core objectives of the applicable community land category in considering actions.

Environmental Sustainability Strategy 2016-2021

The strategy and action plan addresses the areas of impact, including low-carbon city, water sensitive city, climate resilient city, zero waste city, active and connected city and green and cool city

Issue and Opportunities

- Energy efficiency existing buildings contribute around 80% of our city's emissions - Improving energy efficiency will lower energy bills and emissions
- Renewable energy at building-scale alone is insufficient to reach our city's renewable energy target of at least 33 000 gigawatt hours of electricity to be produced from renewable sources -The City is exploring opportunities to facilitate Environmental Innovation grants, supporting proponents of community renewable energy projects
- Energy storage batteries have been too expensive for most homes and businesses - The city is looking at opportunities for energy storage on our properties and to support its uptake across the city
- Low-carbon technology Waste heat can be converted into cooling via a heatdriven chiller system, and cogeneration and trigeneration low-carbon technology provide opportunities to reduce emissions

Strategies

Design for low water demand and drought resilience

Planning design and management of reserves shall apply the priorities of the Strategy.

Management shall also consider impacts on other park values, uses, and neighbours, and the core objectives of the applicable community land category in considering actions.

Purpose	Key principles	Implications for the plan of management
	 Employ water sensitive urban design techniques Select low water demand plant species Protect existing healthy trees Plant well located canopy tree that provides summer shade and light in winter Supply of quality tree stock Select local provenance, hardy and resilient plant species Engage with local Bushcare groups for plant stock/advice Avoid disturbing existing soil profiles in areas designated for landscaping Create spaces for community gardens – community gardens are 'enablers' creating social connection opportunities for residents, neighbours, businesses 	or management
	Select residential development plants from BASIX to assist BASIX Water score	

Greening Sydney Plan 2012

A greener Sydney can assist:

- To filter and improve the air we breathe
- Provide shade for our houses and streets
- Regulate sunlight to our houses and streets
- Reduce urban run-off and stormwater pollution
- Improve the appearance, economic value and liveability of our Cities
- Provide a connection to nature in our Cities

Establishes a target for expanding the urban forest – increasing canopy cover in the City of Sydney by 50% in the tear 2030 and by 70% in the year 2050

Greener streets

- Create a liveable green network of streets by planting all footpath location with trees
- Plant trees in unused road space
- Central landscaped medians, replacing paving with trees and landscape planting

More parks and open space

- Acquire more land for public open space, and tree and landscape planting
- Balance recreational and functional requirements of parks
- Build habitat parks and landscape City streets to promote and support biodiversity

Greening new development and private land

- Establish guidelines and standards for provision of open space, landscaping and urban canopy in new development
- Promote use of green roofs and green walls on new buildings and development
- Investigate provision of a grant program to provide funding for residents and businesses to plant and maintain large canopy trees on their property

Green links and urban wildlife corridors

 Building wildlife corridors and habitat pockets in residential suburbs Planning design and management of reserves shall apply the targets and strategies priorities of the Greening Sydney Plan in particular with regards to:

- Conservation and consolidation of tree canopy
- Supporting within reserves the continuation broader habitat corridors

Management shall also consider impacts on other park values, uses, and neighbours, and the core objectives of the applicable community land category in considering actions.

Purpose P	Key principles	Implications for the plan of management
-	 Planting on stormwater, gas and power easements main road and rail corridors to create green links Undergrounding and aerial bundle cabling (ABC) of electricity services to expand and improve the quality of the urban forest 	
	Empowering the community to green our city - Building social capital by empowering the community to work together to protect and strengthen the urban forest and landscape.	
-	 Supporting volunteer groups to revegetate and maintain green space and urban habitat 	
-	 Developing a Junior Ranger program to encourage children to assist in the maintenance, monitoring and managing of the City's urban parks and landscape 	
-	 Building community gardens to support residents in sustainable food production and community building Establishing a City Farm Sustainability Learning Centre 	

Harbour North Public Domain Study 2012

Ideas for improving the public areas of the Harbour Village North precinct of the City which are to be used as guidelines for future development Guiding directions include:

- Improve access connectivity and wayfinding
- Create a network of linked parks and upgrade existing open spaces
- Respect and celebrate heritage, conserve and restore Observatory Hill
- Celebrate landform and harbour views
- Support Walsh Bay cultural precinct and enhance cultural ribbon connections
- Strengthen local communities and support local economies

The study notes a series of recommended projects which have been integrated into the PoM as applicable

Planning design and management of reserves in the plan area shall apply the identified principles and strategies (note these have been included where applicable in management targets and Strategies in the PoM).

Management shall also consider impacts on other park values, uses, and neighbours, and the core objectives of the applicable community land category in considering actions.

Innovate Reconciliation Action Plan 2015-2017

A RAP is the strategic framework developed by Reconciliation Australia for organisations to document and progress the aims of reconciliation within their sphere of influence. The RAP demonstrates practical actions toward reconciliation. By improving the City's work with Aboriginal and Torres Strait Islander people, the City can become a more innovative, courageous and respectful organisation.

Key Actions

- Continue to implement the City's Principles of Cooperation with the Metropolitan Local Aboriginal Land Council.
- Engage Aboriginal and Torres Strait Islander communities in the City's projects and decision-making process.
- Contribute to and strengthen networks within the local government sector to promote reconciliation.

Management of reserves shall seek to implement the key Actions of the RAP in particular providing a voice for Aboriginal and Torres Strait Islander peoples in Crown reserve management.

Purpose	Key principles	Implications for the plan of management
Purpose	 Key principles Strengthen networks within the RAP community and promote collaboration and knowledge sharing on reconciliation. Investigate opportunities to support Recognise: the campaign to create constitutional recognition for Aboriginal and Torres Strait Islander peoples. Recognise Aboriginal and Torres Strait Islander histories, cultures and achievements in Sydney through the Eora Journey: Recognition in the Public Domain. Promote cultural knowledge and understanding by establishing a local cultural centre. Celebrate and share Aboriginal and Torres Strait Islander cultures through an annual significant event. Acknowledge Aboriginal and Torres Strait Islander cultures and histories through the naming of places within the City. Increase knowledge within the broader community of the history, heritage, cultures and social values of the Aboriginal and Torres Strait Islander communities of Sydney. 	-
	 Show respect to traditional custodians by continuing to implement the City's Protocols for working with Aboriginal and Torres Strait Islander communities including Acknowledgement of Country and Welcome to Country protocols. Promote economic prosperity for Aboriginal and Torres Strait Islander peoples in Sydney. Explore opportunities to increase supplier diversity Respond to the needs of Aboriginal and Torres Strait Islander communities 	
Dork Eitness Equipment Die	 through local programs and services. Increase the effectiveness of the City's grant and sponsorship program for Torres Strait Islander groups, organisations and businesses. 	

Park Fitness Equipment Plan 2015

Reflects the Council's commitment to establishing a network of outdoor fitness equipment facilities in the local government area, complementing existing installations. The plan identifies sites and equipment for future facilities

Objectives

- Increase provision of outdoor fitness equipment, so all members of the community are within 800m of outdoor fitness equipment
- Encourage greater participation in physical activity to help the public reach their recommended levels of physical activity
- Prioritise installation of outdoor fitness equipment to ensure areas with the least fitness equipment are provided for in the next 5 years

Investigation and potential for fitness equipment in reserves shall be done in consideration of plan recommendations for siting and equipment.

Provision of fitness equipment shall also consider impacts on other park values, uses, and neighbours, and the core objectives of the applicable community land category in considering actions.

Purpose	Key principles	Implications for the plan of management
	 Engage the community, promoting greater social inclusion 	
	 Ensure best practice planning and design of outdoor fitness equipment facilities 	
	Recommendations	
	 Bourke Street Park, Woolloomooloo - retain 	
	 Embarkation Park, Potts Point - new facility, Parks Fitness Equipment Program 	
	 Waterloo Park - new facility, Park Fitness Equipment Program. 	
	 Turruwul Park - new facility, Park Fitness Equipment Program. 	
	 Gunyama Park - new facility, Master plan / Capital Upgrade Works. 	
	 Alexandria Park - new facility, Park Fitness Equipment Program. 	
	 Sydney Park, St Peters - retain. 	
	 Perry Park, Alexandria - removal. 	
	 South Sydney Rotary Park - upgrade facility, Park Fitness Equipment Program. 	
	 Victoria Park - new facility, Master plan / Capital Works Upgrade. 	
	 Johnstons Creek Parklands - new facility, Master plan / Capital Works Upgrade. * 	
	 Bicentennial Park - removal, replaced by new facility at Johnstons Creek Parklands. * 	
	 Wentworth Park, Glebe – retain 	
	 Pirrama Park - new facility, Park Fitness Equipment Program 	
	 Observatory Hill Park, Millers Point - expanded facility, Park Fitness Equipment Program. 	

Urban Ecology Strategic Action Plan 2014

A vision for the Plan is to restore and conserve resilient urban ecosystems that support a diverse range of locally indigenous flora and fauna species, and in so doing to create a liveable City for all of its inhabitants

Strategic Action Plan

Objectives and targets are identified for the following:

Locally indigenous vegetation

- Protect, expand and improve condition of naturally occurring locally indigenous vegetation, including possible remnants.
- Increase the extent of bush restoration sites across the LGA and maintain sites in good condition.
- Re-establish representative patches of the likely original vegetation communities.

Fauna

 Protect and enhance sites that provide habitat for priority fauna species. Management of reserves shall seek to implement the key Actions of the Plan where possible.

Ecology related actions shall also consider relationship to other park values and uses, and the core objectives of the applicable community land category.

Purpose	Key principles	Implications for the plan of management
	 Increase the distribution and abundance of priority fauna species across the LGA Habitat connections 	
	 Improve habitat connectivity across the LGA, particularly between priority sites, and between identified habitat areas in adjoining LGAs. 	

Urban Forest Strategy 2013

Plan for development and protection of the City's urban forest

Motivations

- Urban forests play a vital role in the health, social framework and economic sustainability of a city
- Trees improve our air, soil and water quality, while also improving mental health and wellbeing
- Canopy coverage over paved surfaces is a cost-effective means of mitigating urban heat islands
- This will also reduce emissions of hydrocarbons involved in ozone depletion, while increasing pavement longevity
- An Urban Forest Strategy will assist the City in managing the conceptual shift from dealing with trees individually, to managing vegetation as a collective and integrated canopy

Key Initiatives and Objectives

- Prioritise maintenance and protection of existing tree population – maximise benefits received from this asset
- Increase average total canopy cover from current 15/5% to 23.35% by 2030, and then to 27.13% by 2050, through targeted programs for trees in streets, parks and private property
- Improve age spread of street and park trees by increasing species diversity, while also ensuring the population does not compromise more than 40% for any particular family, 30% for any particular genus, and 10% for any one species
- The City will engage and educate the community on the benefits of trees and their management requirements, assisting community participation in the greening of Sydney

Management of reserves shall seek to implement the key Actions of the Strategy where possible.

Tree canopy actions shall also consider relationship to other park values and uses, and the core objectives of the applicable community land category.

Water Savings Action Plan 2012

Identifies the actions required to sustainably manage potable water consumption while delivering high quality parks and urban landscape

Key Issues

- Water use is variable
- Expectation Maintenance and water use are directly influenced by expectations for parkland presentation.
- Demand Parks are maintained for the enjoyment and use of the community.
 Management of parklands and the

Management of reserves shall seek to implement the key Actions of the Plan where possible.

Tree canopy actions shall also consider relationship to other park values and uses, and the

Purpose	Key principles	Implications for the plan of management
	 subsequent water use is influenced by the demands on use for parklands. Increase in irrigated area Timing of water restrictions – It should be noted that in 2006 when base line figures for 2030 were taken, Sydney Water had rigorous restrictions on water use in parklands. Accuracy of information- 	core objectives of the applicable community land category.
	 Specialised technology and consistency of information – Progression in water management has seen the development of a number of tools for managing water use, and subsequently managing data. Consistency in information is essential when measuring water efficiency. 	
	Key actions to be delivered:	
	 Exceeding the Sustainable Sydney 2030 target of 10% recycled water usage in the City's Parks; 	
	 Change of water consumption measurement from an absolute target to a water efficiency measure of litres per square metre; 	
	 Installation of smart meters to improve the measurement of non-potable water use at 30 sites; 	
	 Set water budgets for the City's top 30 water using parks which allow for average, dry and wet years; 	
	 Construct storm water harvesting and treatments systems at Alexandria Park, Waterloo Oval and Pirrama Park (old part); 	
	 Connect Erskineville Oval to the Sydney Park water re-use project; 	
	 Upgrade irrigations systems at Alexandria Park, Waterloo Oval, Jubilee Oval and Pirrama Park (old part); and, 	
	 Implement an irrigation testing and efficiency program on the top 10 water using parks. 	

